Appendices to Proof of Jim Phillips BSC (Hons), MA, MCIEEM Land at Chichele Road, Oxted

Appellant: CALA Group Ltd

Planning Inspectorate Appeal No.: APP/M3645/W/24/3345915

Tandridge District Council Application No. TA/2023/1345

2nd September 2024

Appendices

Appendix 1: Habitat maps

Appendix 2: Badger Survey

Appendix 3: Bat Survey

Appendix 4: Bird Survey

Appendix 5: Reptile Survey

Appendix 6: Amphibian Survey

Appendix 7: Invertebrate Survey

Appendix 8: Biodiversity Net Gain Assessment (separate report)

APPENDIX 1

Land at Chichele Road, Oxted: Grassland and Woodland Survey Update



APPENDIX 1 - LAND AT CHICHELE ROAD, OXTED: GRASSLAND AND WOODLAND SURVEY UPDATE

1 HABITAT SURVEY

1.1 Introduction

1.1.1 The ES chapter provides details of the habitat surveys undertaken in 2022, an updated survey of the grassland and woodland was undertaken in 2024 as set out in the following update.

1.2 Grassland survey

Method

- 1.2.1 An updated 'walkover' was undertaken on the 7th July 2024 to provide a generic list of all species observed.
- 1.2.2 In addition to this, three quadrat samples were also undertaken (figure 1), these were surveyed using professional judgement using 1x1m2 quadrats sample.
- 1.2.3 Information collected within each quadrat included aspect, slope, average ground cover, sward variation, species, and their percentage cover. The DAFOR scale was used as for recording the relative abundance of plant species. The name DAFOR is an acronym for the abundance levels recorded: Dominant (D), Abundant (A), Frequent (F), Occasional (O) and Rare (R).



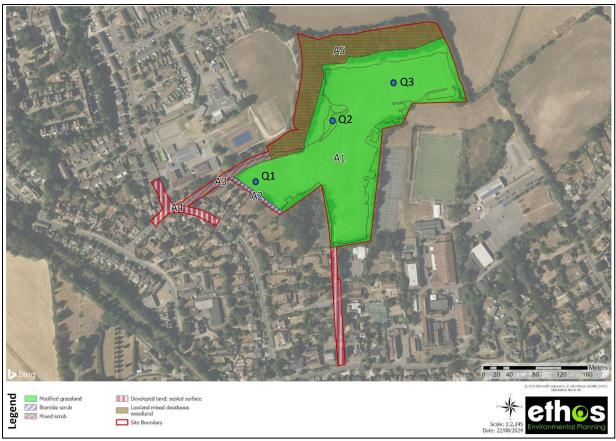


Figure 1 Grassland Quadrat Locations

Results

UKHab maps

1.2.4 Updated UKHab maps are provided at figures 2 and 3, which provide clarification over the extent and classification of the woodland as 'lowland deciduous woodland' (which had been mis-labelled as 'Other Broadleaved Woodland' in the 2022 technical appendices).



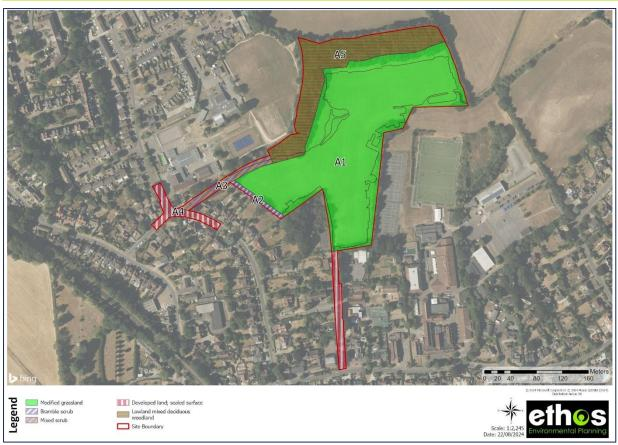


Figure 2 UKHab map (2024)



Figure 3 Hedgerow Map (2024)



Species recorded

1.2.5 The following table lists the species recorded in the grassland in the walkover and quadrat surveys undertaken on 7th July 2024. Photos from the field survey are provided below (photos 1 and 2).

Quadrat/Survey	Species and Abundance
Site Walkover	Dominated by Yorkshire fog (Holcus lanatus), cocks foot (Dactylis glomerata), perennial ryegrass (Lolium perenne), creeping bent (Agrostis stolonifera). Occasional curly leaved dock (Rumex crispus), hawkbit (Leontodon sp.), ribwort plantain (Plantago lanceolata), oxeye daisy (Leucanthemum vulgare), meadow foxtail (Alopecurus pratensis), common hogweed, ragwort (Heracleum sphondylium), white clover (Trifolium repens), selfheal (Prunella vulgaris), meadow buttercup (Ranunculus acris), creeping buttercup (Ranunculus repens), vetch (Vicia spp.), false oat grass (Arrhenatherum elatius), red clover (Trifolium pratense), common fleabane (Pulicaria dysenterica), field bindweed (Convolvulus arvensis) Ragwort (Jacobaea vulgaris). The occasional species are mostly focused within the margins.
Q1	Yorkshire fog - D Perennial rye-grass - D Creeping bent - A Creeping buttercup - A
Q2	Yorkshire fog - D Perennial rye-grass - D Curly leaved dock - R Creeping buttercup - R Vetch spp O White clover - O Creeping bent - A Ragwort - R
Q3	Yorkshire fog - D Perennial rye-grass - A Creeping bent - A Field bindweed - O







Photo 1 Grassland

Photo 2 Grassland

1.3 Woodland Survey

- 1.3.1 A Woodland survey was undertaken in 2022 and set out within the ES chapter, an updated survey was undertaken on the 29th May 2024.
- 1.3.2 The woodland has old woodland indicators including abundant bluebells (Hyacinthoides non-scripta), enchanter's nightshade (Circaea lutetiana), three-nerved sandwort (Moehringia trinervia), wood melick (Melica uniflora) and dog's mercury (Mercurialis perennis). However, the more open areas are dominated by bramble (Rubus fructicosus) patches and the thinner woodland along the north edge has abundant cow parsley (Anthriscus sylvestris), with cleavers locally aggressive (Gallium aparine). The understorey is well developed with ash (Fraxinus excelsior), holly (Ilex aquifolium), hawthorn (Crataegus monogyna), crab apple (Malus sylvestris) and some hazel (Corylus avellana). Small wood is abundant, but the larger trees mainly ash and oaks (<150 years old). There is one larger oak (Quercus sp.) with extensive epicormic growth. Photos 3 6 show typical areas of the woodland.



Photo 3 Woodland Photo



Photo 4 Woodland Photo





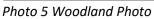




Photo 6 Woodland Photo

APPENDIX 2

Land at Chichele Road, Oxted: Badger Survey



APPENDIX 2 - LAND AT CHICHELE ROAD, OXTED: BADGER SURVEY

1 INTRODUCTION

1.1 An updated badger survey has been undertaken to assess how the site is used by badgers with the main objective to locate any badger setts on or adjacent to the site. Badgers and their setts are protected under the Protection of Badgers Act 1992 as amended by the Hunting Act 2004.

2 METHODOLOGY

- 2.1 A walkover of the site was undertaken on 25th June 2024. The survey involved two ecologists searching the site for signs of badger and included a search of the development site and surrounding habitats (where feasible) for any evidence including setts, foraging signs (snuffle holes), runs and latrines. Any field signs of badger seen during other surveys undertaken onsite were also noted.
- 2.2 It is important to classify each sett and determine its use by the social group. This involves counting the number of entrances per sett and assessing sett use based on the following criteria:
 - Well-used: being clear of any debris or vegetation, obviously in regular use and may or may not have been excavated recently;
 - Partially-used: not in regular use and have debris such as leaves and twigs in the entrance or have moss and/or other plants growing in or around the entrance.
 Partially-used holes could be in regular use after a minimal amount of clearance; and
 - Disused: not been in use for some time, are partially or completely blocked and could not be used without considerable amount of clearance. If the hole has been disused for some time, all that may be visible is a depression in the ground where the hole used to be, and the remains of the spoil heap, which may be covered in moss or plants.
- 2.3 Where setts were found, activity levels were scored using the following criteria:
 - number of well-used holes (with one or more of the features: well-worn entrance; freshly excavated soil; bedding material);
 - number of partially used holes (leaves or twigs in entrance and/or mosses and other plants growing in or around entrance);
 - number of disused holes (partially or completely blocked, with considerable amount of excavation required for reoccupation).

2.2 Camera Trap Surveys

2.1 To aid in the classification of the potential sett, camera trap surveys was undertaken with trail cameras deployed outside the potential sett entrances on the 25th June and



collected on the 29th July 2024. Data was analysed for any evidence of badger to aid assessment and classification of the sett. The date, times and type of behaviour were noted.

- 2.2 As a guide to classifying each sett the following criteria is followed:
 - main setts usually have several well used holes with radiating tracks, latrines and other signs of activity. The actual number of holes can vary greatly, depending on social group size and soil conditions. Several holes with large spoil heaps and obvious paths emanating from and between sett entrances.
 - Annex a secondary sett, close to the main sett. Will normally be connected to the sett with very obvious tracks. Annexes may not be occupied constantly, even when the main sett is very active. Normally less than 150m from main sett, comprising several holes.
 - Subsidiary occurring at a greater distance from the main sett, and not as clearly linked to it as an annex. These setts will clearly fall within the territory of a social group and may be seasonally used by badgers; and
 - Outlier less frequently used, these setts may be colonised by other species when
 not in use by badgers. Outliers may represent a temporary sett, or a habitation for
 migrating individuals, or those excluded from a social group.

3₁ RESULTS

3.1 The badger walkover survey found potential signs of badger on site in the form of three mammal holes in the south of the site near to an existing entrance (see figure 1).



Figure 1 Mammal holes along southernmost southwest boundary



3.2 A mammal track led from the holes along the fence line and to the offsite woodland. The northern hole was quite vertical in its underground trajectory; the middle hole led directly under the wooden fence line offsite and the third hole was partially filled with leaf litter. No field signs of badger were found near to this hole. Camera trap surveys were carried out to monitor use of these holes.





Photo 1 Mammal trail leading to hole 1



Photo 2 Hole 1 in proximity to the fence



Photo 3 Hole 2, under fence

Photo 4 Hole 3 in proximity to the fence

- 3.3 The camera trap surveys recorded a single badger (a cub) passing the area, however there was no evidence of the badger entering or exiting any of the holes. Other videos recorded fox entering/exiting on of the holes with suitable time elapsing in-between to confirm the hole is used by fox for resting.
- 3.4 One sighting of badger was recorded during a bat transect survey onsite. A badger cub was seen on 1st June towards the south of the site by the fence line. The badger commuted away through the entrance gate at the south of the site.





Photo 5 Fox entering hole 1



Photo 6 badger commuting and investigating camera

4 SUMMARY

- 4.1 There is evidence that badger use the site for commuting. This has been confirmed through live sightings and recordings of badger.
- 4.2 One mammal hole on site is confirmed to be used by fox. Mammal holes 1 to 3 are currently assessed to be unactive for badger.
- 4.3 An updated badger survey will need to be carried out a minimum of 60 days prior to any works being carried out to re-assess the current status of the mammal holes. Should any mammal holes be confirmed to be in use by badger, a badger mitigation



strategy will be prepared and agreed in writing with the local planning authority. The requirement for this can be secured by planning condition.

APPENDIX 3

Land at Chichele Road, Oxted: Bat Survey Update



APPENDIX 3 - LAND AT CHICHELE ROAD, OXTED: BAT SURVEY UPDATE

1 INTRODUCTION

1.1 Bat surveys undertaken in 2022 included ground level assessment of trees, three activity surveys and static surveys which combined covered the months of May, June, July and September. Additional bat surveys have been undertaken in 2024 to supplement the existing baseline on how the site is being used by bats. The methodologies for the updated bat surveys have been informed by the Bat Conservation Trust *Bat Surveys Good Practice Guidelines* (Collins, 2023).

2 METHODOLOGY

2.1 Ground Level Tree Assessment

- 2.1.1 The methodology draws upon guidance within Collins (2023) and the Bat Tree Habitat Key (2018). The surveys were undertaken using binoculars and a high-powered torch to view features from the ground and from a distance where access was restricted. Details on the potential roosting features were recorded as well as information to identify the specific trees. This included tree height, diameter at breast height, species, mortality of tree, and the tree location.
- 2.1.2 Potential roosting features on trees were identified as any feature within a tree that could provide shelter for a roosting bat. These features result from the following three mechanisms:
 - Disease and decay;
 - Damage; and,
 - Associations.
- 2.1.3 Tree with no potential roost features were assessed as having 'negligible' potential for roosting bats. Trees with potential features have been categorised to suitability following the guidelines (Collins, 2023) set out in table 6.2 (extract below):

Table 6.2. Guidelines for categorising the potential suitability of PRFs on a proposed development site for bats, to be applied using professional judgement.						
Suitability Description						
PRF-I	PRF is only suitable for individual bats or very small numbers of bats either due to size or lack of suitable surrounding habitats.					
PRF-M	PRF is suitable for multiple bats and may therefore be used by a maternity colony.					



2.1.4 Trees with features suitable for roosting bats were assessed as having 'PRF-I' or 'PRF-M' suitability for bats. Trees with 'PRF-I' potential for roosting bats were not subject to additional survey, in line with BCT survey guidelines. Should any trees be identified to be of moderate potential or support any PRF-Ms further surveys should be undertaken. Justification is provided, in the form of a detailed description and photographic evidence, to demonstrate how the classification of 'PRF-I potential' and/or 'PRF-M potential' had been made. Recommendations will be made as necessary if any trees with low potential are to be impacted.

2.2 Activity surveys

2.2.1 Three activity surveys were undertaken at the site on 22nd April, 4th July and 20th August 2024. The survey involved a pair of surveyors walking a transect around the site, as shown in Figure 1. The surveys began at sunset and finished approximately two hours after sunset. The bat detectors used during the surveys included an Echo Meter Touch. All calls recorded were analysed using Bat Explorer and Kaleidoscope software and were compared to a library of known bat calls to confirm species presence.



Figure 1 Transect route



2.3 Static detector surveys

- 2.3.1 Three static bat detectors were deployed across the site at the same three locations for five consecutive nights in the months of April, May June, July and August 2024 (figure 2).
- 2.3.2 Wildlife Acoustics Song Meter 4 (SM4) passive bat detectors were used for all surveys. The detectors provide information to inform an assessment of the assemblage of bat species across the site and to highlight areas of activity. All calls recorded were analysed using Kaleidoscope Software and the BTO pipeline.

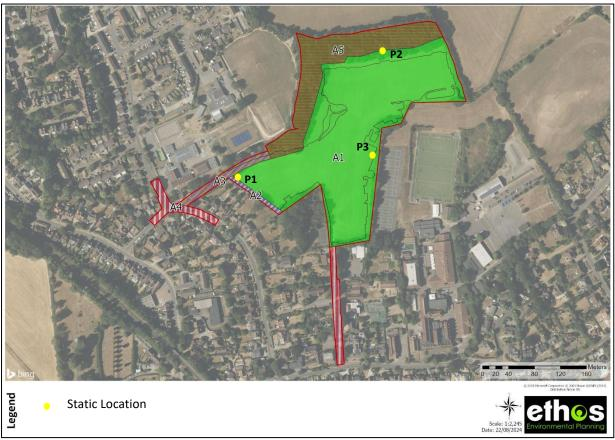


Figure 2 Static detector locations



3 RESULTS

3.1 Ground Level Assessment

- 3.1.1 The full table of results are presented in appendix 1 of this report.
- 3.1.2 A total of eight trees are identified on the tree plan for removal. Of these eight trees only one tree, T52, had any potential roosting features for bats. The features were both PRF-Is, only suitable for individual or low numbers of bats. The tree is assessed to be of low potential for roosting bats and no further survey is needed.
- 3.1.3 Loss of these potential features suitable for bats to utilise for roosting, will be mitigated with the installation of two bat boxes on suitable retained trees.
- 3.1.4 Six trees were assessed as negligible; and one undetermined due to a lack of accessibility (T64) through dense scrub habitat.

3.2 Activity Surveys

- 3.2.1 A summary of the bat activity surveys is included below, and the environmental variables recorded during the surveys are shown in the table 1 and codes used in the description of bat species are as follows:
 - CP Common pipistrelle (Pipistrellus pipitrellus)
 - SP Soprano pipistrelle (Pipistrellus pygmaeus)
 - NOC Noctule bat (Nyctalus noctula)
 - SER Serotine bat (Eptesicus serotinus)
 - DAU Daubenton's bat (Myotis daubentonii)
 - BLE Brown long-eared bat (Plecotus auritus)
 - PIP Unidentified pipistrelle bat
 - LHS Lesser horseshoe bat (Rhinolophus hipposideros)
 - GHS Greater horseshoe bat (Rhinolophus ferrumequinum)
 - MYO Unidentified myotis bat
 - HNS Heard, but not seen bat

Table 1 Environmental variables for bat activity surveys

Date	22 nd April		4 th July		20 th August	
Sunset/Sunrise	20:09		et/Sunrise 20:09 21:20		20:13	
Start / End time	20:10	22.10	21:20	23:20	20:15	22:10
Temperature (°C)	12.2	11.1	17.9	17.2	18.9	17.2
Humidity (%)	72.1	74.2	68.2	73.1	68.1	63.2



Date	22 nd April		pril 4 th July		20 th August	
Cloud cover (oktas)	8	8	1	1	0	0
Avg. Wind speed (m/s)	1.3	1.2	1.5	1.1	0.9	0.9
Rain	Earlier	Earlier in day		ne	No	ne

Activity survey 1 - 22nd April, 2024

- 20:32 CP pass on woodland edge;
- 20:40 CP briefly foraging in N/W of site;
- 21:12 CP pass on W boundary;
- 21:46 CP brief record on woodland edge.
- Extremely quiet survey, weather was average but not optimal.

Activity survey 2 – 4th July, 2024

- 21:35 CP foraging in corner of woodland;
- 21:42 faint call HNS, likely foraging in woodland;
- 21:43 foraging around woodland edge;
- 21:51 CP x 2 foraging and social calling in corner by woodland
- 22:05 brief CP call HNS;
- 22:18 brief CP foraging along woodland edge near NW boundary;
- 22:19 CP HNS brief faint call woodland edge;
- 22:22 HNS CP but continuous foraging, likely in/around woodland;
- 22:40 CP x 2 foraging and social calling along woodland edge along NW boundary;
- 22:45 CP foraging in NW corner around woodland;
- 23:11 brief call HNS

Activity survey 3 – 20th August

- 20.59 brief CP HNS north eastern corner by woodland;
- 21.03 CP continuous foraging, along eastern hedgerow;
- 21.12 CP HNS likely foraging, faint call and not in close proximity to woodland;
- 21.17 CP social calling came from north, foraging along hedgerow N/W;
- 21.26 CP foraging briefly east boundary;
- 21.34 CP HNS east boundary;
- 21.39 CP commuting along east boundary;
- 21.45 CP HNS very brief, woodland edge;
- 21.55 CP HNS very brief, woodland edge;
- 22.17 CP HNS very brief, woodland edge.



3.3 Static Surveys

3.3.1 Tables 2 and 3 below provide a summary of the static bat detector results, with table 2 showing the total calls and assemblage of species per month, whilst table 3 shows the total records by species and location.

Species	April	May	Jun	Jul	Aug
Common Pipistrelle	921	1968	6071	6012	2354
Soprano Pipistrelle	45	94	570	51	113
Nathusius' Pipistrelle			3		
Brown Long-eared Bat	6	19	8	27	29
Leisler's Bat	34	61	140	49	9
Noctule	5	19	6	22	42
Serotine	27	181	17	36	19
Daubenton's Bat		8	13	27	51
Natterer's Bat		3	33		3
Whiskered Bat		3	5	25	24
Other Myotis Spp	1	2	1		
Grand Total	1039	2358	6867	6249	2644

Table 2 Summary of static surveys results (total by month)

	Location 1: East	Location 2: West	Location 3: Northern
Species	Boundary	Boundary	Woodland Boundary
Common			
Pipistrelle	2971	1813	12542
Soprano Pipistrelle	93	68	712
Nathusius'			
Pipistrelle			3
Brown Long-eared			
Bat	46	21	22
Leisler's Bat	46	6	241
Noctule	43	28	23
Serotine	201	18	61
Daubenton's Bat	28	17	54
Natterer's Bat	5	1	33
Whiskered Bat	2	2	53
Other Myotis Spp	4		
Grand Total	3439	1974	13744

Table 3 Summary of static surveys results (total by location)

3.3.2 The survey results reflect the previous assessment (2022), which identified that bat activity is dominated by common pipistrelle bats, notably along the boundary between the grassland and woodland in the north of the site. The results indicate that this area is used for foraging and commuting; the woodland edge is assessed to be of 'Local' importance for commuting and foraging common pipistrelle bats.



4 ASSESSMENT AND MITIGATION

- 4.1 The scheme is providing a 15m buffer to the ancient woodland, this will include retention and enhancement of the existing grassland habitat and new buffer planting and fencing between the development and the 15 metre buffer edge (as shown on the Ancient Woodland Mitigation Plan drawing). The submitted lighting plan also demonstrates that this buffer will be a dark area (below 0.5 lux) and will continue to provide suitable habitat and conditions for commuting and foraging bats.
- 4.2 The boundary hedgerows which are also used for occasional commuting are also being retained outside of garden curtilage and will remain as dark corridors which will maintain their availability for use by bats.
- 4.3 It is assessed that the sensitive design together with mitigation provided through the buffers and lighting design will retain suitable commuting and foraging habitat for the local bat assemblage.
- 4.4 It is therefore conclude that the scheme will not have a significant effect on bats.



APPENDIX 1 GROUND LEVEL ASSESSMENT DATA

Table 4 Ground level assessment of trees to be removed

	able 4 Ground level assessment of trees to be removed					
	be removed					
Tree number		Suitability for force for force for the contraction of the contraction	Photograph(s)			
Т30	Common oak	Negligible				
Т33	Goat willow with decaying limbs. No PRFs.	Negligible				
G35	Silver birch, beech. No PRFs.	Negligible				



Trees to	be removed		
Tree number		Suitability for foosting bats	Photograph(s)
Т52	Two PRF-Is, small areas of lifted bark on limbs in the canopy. No further survey. Mitigation – two bark bat boxes on suitable retained trees	Low	
G54	Mixed scrub, hawthorn, bramble	Negligible	
Т62	Norway Maple No gaps around wound, or under bark.	Negligible	



Trees to	be removed		
Tree number	Shacias / Dascrintion	Suitability for roosting bats	Photograph(s)
T63	Goat willow. No PRFs.	Negligible	
T64	Hawthorn	Unknown	Not accessible for survey.




Trees to b	e retained		
Tree number	Species / Description	Suitability for roosting bats	Photograph(s)
T1	Ash Knot hole, south facing. PRF I (potential PRF-M).	Low to moderate	
T2 -T6	Scoped out – set back, either neg	igible or no visible	PRFs observed from walking the woodland edge.
Т7	Common oak Decaying limbs with traverse cracks and another with potential cavity. Potential PRF-Ms		
T8-21	Scoped out – set back, either neg	igible or no visible	PRFs observed from walking the woodland edge.



T22	No features visible, ivy cover however very thin. Limited access around entire tree		
Т23	PRF-I (possible PRF-M) on dead limb. Crown decay but no PRFs	Moderate	







T25	Very limited visibility so precautionary medium eligibility Some lifted bark on branch near top of crown.		
Т26	Common oak Potential PRF-M, lifted and cracked limb, but limited access to inspect	High	
T27	Common oak	Not accessible.	



T28	Goat willow No PRFs	Negligible	
Т29	Common oak Decaying branches with traverse cracks, potential PRF-M.	Moderate to high	
T30	Refer to tree removal table		
	Common oak		
	Precautionary PRF-M, limb with potential cavity. Dead limb with cracks & lifted bark. Limited access.)	
T32, T33	Refer to removal table.		



Т34	Willow Very minor flaking bark, not suitable.	Negligible	
T35	Refer to tree removal table.		
T36, T37	Not accessible.		
Т38	Cherry Decaying limbs, no PRFs	Negligible	



T39 (offsite)	Numerous areas of lifted bark, very flakey and exposed and/or very small gaps. A few areas on Momain trunk more suitable. Limited access. 3 PRF-Is.	derate	
T40 – T47	Scoped out (west woodland/hedgerov	v and southwest hedgerow)	
	Some ivy cover, thin stemmed, & Neg large roots exposed		



T49	Some ivy cover, thin stemmed, & large roots exposed	⁴ Negligible	
T50 – A2	Common oak 2 PRF-Is, minor areas of lifted bark. Potential lighting impacts Mitigation required in RPZ (call parking bays).	Low	



T51.1	Ash No PRFs.	Negligible	
T51.2	Common oak	Negligible	
T51.3	Ash No PRFs.	Negligible	



T51.4	Ash No PRFs.	Negligible	
T51.5	Common oak Light Flaking bark, but not suitable	Negligible	



T51.6	Hawthorn Light Flaking bark, but not suitable.	Negligible	
151.7	Ash One shallow wound. Not suitable.	Negligible	



T51.8	Ash No PRFs.	Negligible	
T51.9	Hawthorn No features	Negligible	
T51.10	Ash No features	Negligible	above
T51.11	Ash No features.	Negligible	above
G52	Refer to removal table.		
T53-B2	Common oak	Negligible	



T54	Refer to removal table.		
Т55	Ash Very minor areas of lifted bark. None assessed as suitable.	Negligible	
T56 (offsite)	Common oak	Negligible	Not taken
G57	Blackthorn, common oak, ash, field maple. Overall lack of suitable features. One blind knot hole on ash. Some ivy cover on a maple and a wound on upper canopy but young and thin stemmed. A couple of mature hawthorns, partly dead with flaking bark and very minor, not suitable.	Negligible	
Т58	Hawthorn Lightly flaking bark, not suitable.	Negligible	



T59 (H60)	Hawthorn (offsite) and hedgerow.
W61	Northern section of woodland, scoped out.
T62, T63	Refer to removal table.
T64	Hawthorn- not accessible.
T65 to T69 (H72)	New access road, not accessible for survey. (T68 wild cherry, T67 hawthorn, T66 common oak, T65 common oak)

APPENDIX 4

Land at Chichele Road, Oxted: Breeding Bird Survey



APPENDIX 4 - LAND AT CHICHELE ROAD, OXTED: BREEDING BIRD SURVEY

1 METHODOLOGY

1.1 Birds

- 1.1.1 All bird surveys included an assessment of the habitats on site for their potential to support protected and notable species of bird. Targeted bird surveys included three breeding bird surveys and an automated static survey within the key breeding bird period, the details of which are discussed below.
- 1.1.2 The main habitats impacted on site comprise the area of modified grassland, with boundary woodland and hedgerows being retained and buffered. Therefore, it was considered that sufficient information could be gathered from three surveys (as opposed to six required for more complex sites), along with static monitoring. This is in line with the BTO guidance which states "fewer survey visits may be justified for projects with very limited impacts, or sites with habitats of low value for birds".

Breeding Bird Survey

- 1.1.3 Three surveys were conducted on the 25th April (Dawn), 22nd May (Dusk) and 6th June 2024 (Dawn). A walked transect of the site was undertaken as shown at figure 1. The surveys were undertaken by Jim Phillips, supported by different members of his team (Kane Burchill, Sarah Forsyth, Steph Green).
- 1.1.4 The dawn surveys were undertaken approximately between one hour before sunrise and half an hour after sunrise. The dusk survey was conducted one hour before sunset extending to one hour after to detect any nocturnal species.
- 1.1.5 Information recorded during the survey included all species encountered on the site or land adjacent. The approximate locations of all species were plotted on a site map together with behaviours observed such as nest building, nest activity, birds displaying territorial behaviour, singing birds, calling birds and foraging activity. This information was recorded over three site visits to form a species map of the birds present on site.

<u>Automated / static surveys</u>

1.1.6 One bird static survey was used to provide information on the composition of bird species present and to support the findings of all bird surveys carried out onsite as a supplementary survey method. The location of the detector, along the woodland edge and adjacent to the grassland habitat, was chosen to allow coverage of bird species using the key bird habitats onsite to help identify a diverse bird assemblage. The location of the static detector is shown in Figure 1.



- 1.1.7 The deployment followed the recommended breeding bird survey methodology (Bird Survey & Assessment Steering Group, 2023) with recording set to a time-sampling approach, recording one minute in every ten, twenty-four hours a day. The survey period was extended from the standard five day range to fifteen days to maximise detection rates of bird species. The deployment period was from 22nd May to 6th June 2024.
- 1.1.8 The calls were processed and analysed using the analytical software Quicksight. This software uses automated recognition of bird vocalisations whilst also taking into account the location probability and detection confidence of the record. Any calls below a detection confidence of 0.85 were excluded from the results. For accuracy of call classification, a sub-sample of unusual/rare species records, in context of the site location and habitats present, were manually verified using Audacity software. All calls were checked by experienced ornithologists familiar with bird vocalisations and species distribution, with verification supported call comparisons to Xeno Canto. All false records were excluded from the analysis.

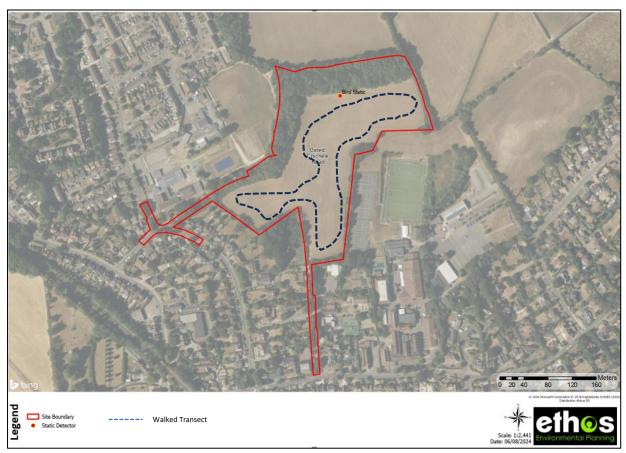


Figure 1 Walked transect and Location of bird static detector



2 RESULTS

2.1 Desk study

- 2.1.1 There were ten bird records returned in the data search, all from 1996, identifying seven bird species within a 1km radius of the site. The records included six common species of gardens and woodland currently on the Birds of Conservation Concern (BoCC) green list, namely robin (*Erithacus rubecula*), blue tit (*Cyanistes caeruleus*), great tit (*Parus major*), goldcrest (*Regulus regulus*), nuthatch (*Sitta europaea*) and great spotted woodpecker (*Dendrocopus major*) and one record for the BoCC Amber listed wren (*Troglodytes troglodytes*).
- 2.1.2 The aforementioned species are most likely associated with the woodland and woodland edge habitat, nesting in either tree cavities or building cup nests within trees and hedgerows. In addition, the grassland habitat onsite would likely offer limited foraging opportunities for these species as they primarily forage within trees and shrubs and at the base of hedgerows.
- 2.1.3 The site comprises a grassland field with native hedgerow boundaries and a parcel of ancient woodland to the sites' northern boundary. The grassland field provides some opportunities for foraging birds; however, the hedgerows and woodland were assessed to be the key features on site and were assessed to provide suitable breeding as well as foraging habitats for a range of bird species. The wider landscape has functional habitat links to the site in the form of ancient woodland corridors and further parcels of arable and pasture with native hedgerows boundaries.

2.2 Breeding Bird Survey

- 2.2.1 The three breeding bird surveys recorded low levels of activity during each survey, as such, the results are provided as a combined survey results map at figure 2. In total, eight species of bird were recorded including Blackbird (B), Chiffchaff (CC), Robin (R), Wood Pigeon (WP), Wren (WR), Jackdaw (JD), Blue Tit (BT) and Magpie (MG). No species of principal importance were recorded.
- 2.2.2 All of the birds observed were associated with the woodland edge or hedgerows, with no birds observed within the grassland areas.



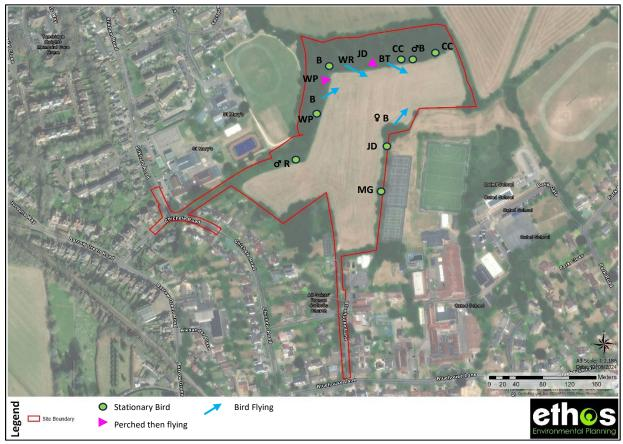


Figure 2 Breeding bird survey results (combined)

2.3 Automated surveys

- 2.3.1 The static detector survey identified twenty-nine species of bird, four of which were Species of Principal Importance (SPI) under the NERC Act 2006 namely linnet (*Linaria cannabina*), song thrush (*Turdus philomelos*), dunnock (*Prunella modularis*), bullfinch (*Pyrrhula pyrrhula*) and species on the Birds of Conservation Concern (BoCC) Amber list including woodpigeon (*Columba palumbus*), wren, tawny owl (*Strix aluco*), oystercatcher (*Haematopus ostralegus*), stock dove (*Columba oenas*), moorhen (*Gallinula chloropus*) and whitethroat (*Curruca communis*). The remaining bird species identified were common species listed on the BoCC green list. The full list of species is shown in Appendix 1.
- 2.3.2 The most frequent bird registrations were of chiffchaff (*Phylloscopus collybita*) followed by tawny owl and goldcrest (*Regulus regulus*), as shown in Figure 3. Only one registration for oystercatcher and two for moorhen, along with the time of day being during the night, indicated that these species are not using the site, but traveling through it. The numerous calls for tawny owl, song thrush, wren and woodpigeon indicate that these species may be utilising the site to nest and forage, as both the woodland, its edge habitats and hedgerows offer opportunities for both species. Call registrations for whitethroat, stock dove, bullfinch and linnet were low compared to other bird species recorded, therefore these species may be more likely nesting and



foraging in the surrounding area, however it is probable that these species will also make use of the woodland and hedgerows onsite.

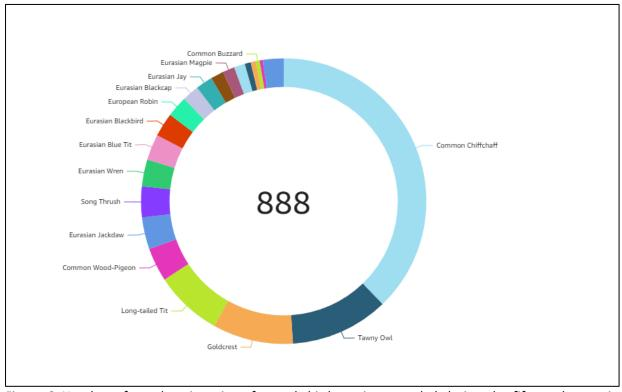


Figure 3 Number of vocal registrations for each bird species recorded during the fifteen day static detector deployment onsite.

Assessment of nature conservation importance

- 2.3.3 Given that the bird species identified within the data search and subsequently in the transect and static detector surveys onsite were species commonly found within woodland and garden habitats, the survey effort is deemed proportional, taking account also of the existing habitats within the development boundary.
- 2.3.4 It is considered that the assemblage of birds present within the woodland, native hedgerows and utilising the woodland edge habitat is of **Local importance** for nature conservation.
- 2.3.5 The key ecological features onsite for these species are the woodland, its edge habitats and the native hedgerows. It is likely that these habitats support bird species in the context of the woodlands connectivity to the wider landscape. These key ecological features are to be retained and enhanced with the inclusion of a 15 m buffer to the woodland edge. The proposed ecological buffer between the woodland edge and the development will prohibit access by residents, benefiting species which may use the woodland edge to nest such as chiffchaff, robin, dunnock and blackcap (*Sylvia atricapilla*).



Impacts, Mitigation and Enhancement

- 2.3.6 Based on the survey results and scheme layout, it is concluded that impacts on birds will be avoided.
- 2.3.7 The scheme does require the clearance of some areas of vegetation, for example to create the access to the site off Chichele Road. These are relatively small areas (approximately 0.1 ha), and this level of vegetation loss is not considered to have any significant impact on the population of birds present on site. The vegetation clearance will need to be undertaken sensitively, and avoid the bird nesting period. The requirement for this can be secured by planning condition.
- 2.3.8 The scheme provides opportunities for providing enhancement measures for birds, and the scheme will provide a minimum of one universal bird nesting box per house and apartment building in line with British Standard (BS 42021), which is a requirement of Cala Homes' Urban Wildlife Strategy (June 2024).



REFERENCES

Bird Survey & Assessment Steering Group. (2023). *Bird Survey Guidelines for assessing ecological impacts*, v.1.1.1. https://birdsurveyguidelines.org [01/05/2024].

Stanbury, A.J; Eaton M.A; Aebischer N; Balmer D; Brown A; Douse A; Lindley P; McCulloch N; Noble D; and Win I (2021) *The status of our bird populations: the fifth Birds of Conservation Concern in the United Kingdom, Channel Islands and Isle of Man and second IUCN Red List assessment of extinction risk for Great Britain*. British Birds 114: 723-747



APPENDIX 1

Table 1 Table of bird species and number of vocalisations recorded during the May to June static detector survey with each species highest legal protection and current conservation status.

survey with each species high		- CITE CONSCIVATION	
Bird Species Common Name	Scientific Name	Total Bird Registrations	UK Legal Protection & Conservation Status
Eurasian Linnet	Linaria cannabina	1	NERC S41, BoCC Red list
Song Thrush	Turdus philomelos	31	NERC S41, BoCC Amber list
Dunnock	Prunella modularis	13	NERC S41, BoCC Amber list
Eurasian Bullfinch	Pyrrhula pyrrhula	1	NERC S41, BoCC Amber list
Common Wood-Pigeon	Columba palumbus	34	BoCC Amber list
Eurasian Wren	Troglodytes troglodytes	27	BoCC Amber list
Tawny Owl	Strix aluco	99	BoCC Amber list
Eurasian Oystercatcher	Haematopus ostralegus	1	BoCC Amber list
Stock Dove	Columba oenas	2	BoCC Amber list
Eurasian Moorhen	Gallinula chloropus	2	BoCC Amber list
Whitethroat	Curruca communis	3	BoCC Amber list
Common Chiffchaff	Phylloscopus collybita	336	BoCC Green list
Common Buzzard	Buteo buteo	4	BoCC Green list
Common Chaffinch	Fringilla coelebs	1	BoCC Green list
Eurasian Blackbird	Turdus merula	24	BoCC Green list
Eurasian Blackcap	Sylvia atricapilla	17	BoCC Green list
Eurasian Blue Tit	Cyanistes coeruleus	26	BoCC Green list
Carrion Crow	Corvus corone	1	BoCC Green list
Eurasian Jackdaw	Corvus monedula	32	BoCC Green list



Eurasian Jay	Garrulus glandarius	17	BoCC Green list
Eurasian Magpie	Pica pica	12	BoCC Green list
Eurasian Nuthatch	Sitta europaea	5	BoCC Green list
Eurasian Treecreeper	Certhia familiaris	3	BoCC Green list
Great Spotted Woodpecker	Dendrocapos major	11	BoCC Green list
European Robin	Erithacus rubecula	21	BoCC Green list
Goldcrest	Regulus regulus	81	BoCC Green list
Great Tit	Parus major	2	BoCC Green list
Long-tailed Tit	Aegithalos caudatus	68	BoCC Green list
European Goldfinch	Carduelis caduelis	2	BoCC Green list
Total		888	

Key to UK legal protection and conservation status -

Schedule 1 (WCA) - Species protected under Schedule 1 of the Wildlife and Countryside Act 1981.

Annex 1 (WBA) – European Council Directive 2009/147/EC on the conservation of wild birds (Bird Directive).

NERC S 41 - Species of Principal Importance (SPI) under the NERC Act 2006.

BoCC - Birds of Conservation Concern on the Red and Amber Lists. Those bird species currently of lowest conservation concern are categorised on the Green list.

APPENDIX 5

Land at Chichele Road, Oxted: Reptile Survey



APPENDIX 5 - LAND AT CHICHELE ROAD, OXTED: REPTILE SURVEY

1 INTRODUCTION

- 1.1 The potential presence of reptiles on site was assessed considering the habitats present (availability of refugia and basking areas) and suitability of surrounding environment. The assessment of habitats was informed by the Herpetofauna Workers Manual (Gent and Gibson, 2003). Where possible, attempts to confirm reptile presence on site were made following Froglife Advice Sheet 10 Surveying for Reptiles through direct observation in reptile "hotspots" and checking of any existing refugia.
- 1.2 Seven presence / absence surveys were targeted to areas most likely to contain reptile habitats and to those areas that may be disturbed as part of the scheme. Searches were undertaken when the air temperature was between 9°C and 18 °C with intermittent or hazy sunshine, little or no wind, and no rainfall.

2 METHODOLOGY

- 2.1.1 Artificial refuges of bitumen roofing felt were deployed in suitable habitat on 22nd May 2024; the grassland margins along the woodland and hedgerow boundaries. Thirty refuges were deployed across the site in accordance with best practice, as shown in Figure 3. The refugia were left to 'bed in', following which they were checked for the presence of reptiles on seven separate occasions from 6th June to 16th July (see Table 1 below).
- 2.1.2 Where reptiles were observed, the species, number of individuals and location were recorded by the surveyor. The sex and maturity of the reptiles were also recorded where feasible. Peak counts of each species were used to assess populations as either 'low', 'good' or 'exceptional' according to Froglife criteria (Froglife, 1999).
- 2.1.3 During the latter part of the survey period, a number of refugia (approximately 10) appeared to have been removed, however, this only affected the final survey and is not considered to be a significant limitation.





Figure 1 Locations of deployed reptile refugia

2.2 Results

2.2.1 The environmental variables for the surveys are detailed in Table 1 and the findings of the targeted reptile surveys are shown in Table 2.

Table 1 Environmental variables recorded during surveys

Visit	Date/ Time	Temperature (°C)	Wind Speed (m/s)	Humidity (%)	Cloud Cover (octas)
1	06/06/2024 (13:50)	16	5	55	3
2	24/06/2024 (20:20)	18	2.2	62	6
3	25/06/2024 (07:45)	17.5	1	57	2
4	04/07/2024 (18:15)	18	7	49	5
5	09/07/2024 (07:20)	17.5	4	69	4
6	17/07/2024 (07:30)	17	4	69	4
7	07/08/2024 (07:00)	16.5	1.9	48	1



Table 2 Reptile survey results

Survey Number	Date	Findings	Locations of Reptiles
1	06/06/2024	None found.	N/A
2	24/06/2024	None found.	N/A
3	25/06/2024	None found.	N/A
4	04/07/2024	None found.	N/A
5	16/07/2024	None found.	N/A
6	17/07/2024	None found.	N/A
7	07/08/2024	None found.	N/A

2.3 Summary

- 2.3.1 There were no observations of reptiles on any of the seven visits undertaken between June to August.
- 2.3.2 The site was found to support a negligible population of reptiles, as on no occasion were reptiles discovered using refuges.

APPENDIX 6

Land at Chichele Road, Oxted: Amphibian Survey



APPENDIX 6 - LAND AT CHICHELE ROAD, OXTED: AMPHIBIAN SURVEY

1 INTRODUCTION

1.1 During previous surveys, a small ephemeral pond in the ancient woodland has been repeatedly dry during the survey window for great crested newts and therefore no surveys for GCN were undertaken. However, in 2024 the wet weather has meant the pond did contain water in spring and therefore an eDNA survey could be undertaken.



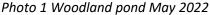




Photo 2 Wet pond - May 2024

2 METHODOLOGY

2.1 The woodland pond on site was subject to eDNA surveys on 22nd May 2024. The survey comprised the collection of 40ml samples from 20 locations around the edge of the pond. Samples were mixed together in a bag and six 15ml samples then extracted and stored within preserving fluid. These samples were then sent to ADAS, who analyse the samples for GCN DNA. This technique has been tested by DEFRA and found to have a reliability of 99.3%. Sampling methodology followed best practice guidance within Analytical and Methodological Development for Improved Surveillance of the Great Crested Newt (Freshwater Habitats Trust, 2014).

3 RESULTS

3.1 The results of the eDNA survey confirmed likely absence of GCN with 12 out of 12 tests negative for presence of GCN DNA. The test results are provided overleaf.

4 CONCLUSION

4.1 The absence of GCN in the ephemeral pond in the woodland in the north of the site provides additional evidence to confirm the previous assessment that GCN are likely absent from site.



Client: Kate Vine,

Ethos Environmental Planning



ADAS Spring Lodge 172 Chester Road Helsby WA6 OAR

Tel: 01159 229249 Email: Helen.Rees@adas.co.uk

www.adas.uk

Sample ID: ADAS-5295	Condition on Receipt: Me	edium Sediment	Volume: Passed			
Client Identifier: Oxted 1	Description: pond water :	samples in preservative				
Date of Receipt: 28/05/2024	Material Tested: eDNA fr	Material Tested: eDNA from pond water samples				
Determinant	Result	Method	Date of Analysis			
Inhibition Control†	0 of 2	Real Time PCR	31/05/2024			
Degradation Control ⁶	Within Limits	Real Time PCR	31/05/2024			
Great Crested Newt*	0 of 12 (GCN negative)	Real Time PCR	31/05/2024			
Negative PCR Control (Nuclease Free Water)	0 of 4	Real Time PCR	As above for GCN			
Positive PCR Control (GCN DNA 10 ⁻⁴ ng/µL)*	4 of 4	Real Time PCR	As above for GCN			
Report Prepared by:	Dr Helen Rees	Report Issued by:	Dr Ben Maddison			
Signed:	Worchas	Signed:	B. Haddisse			
Position:	Director: Biotechnology	Position:	MD: Biotechnology			
Date of preparation:	31/05/2024	Date of issue:	31/05/2024			

eDNA analysis was carried out in accordance with the stipulated methodology found in the Technical Advice Note (WC1067 Appendix 5 Technical Advice Note) published by DEFRA and adopted by Natural England.

ADAS eDNA Results Sheet: 1040068-Ethos Oxted (01) Page | 1 Edition: 01

^{*} If all PCR controls and extraction blanks give the expected results a sample is considered: negative for great crested newt if all of the replicates are negative; positive for great crested newt if one or more of the replicates are positive.

[†] Recorded as the number of positive replicate reactions at expected C₁ value. If the expected C₁ value is not achieved, the sample is considered inhibited and is diluted as per the technical advice note prior to amplification with great crested newt primer and probes.

No degradation is expected within time frame of kit preparation, sample collection and analysis.

^{*}Additional positive controls (10°1, 10°2, 10°3 ng/µL) are also routinely run, results not shown here.



Appendix 1: Interpretation of results

Sample Condition

Upon sample receipt we score your samples according to quality: good, low sediment, medium sediment, high sediment, white precipitate, and presence of algae.

There are three reasons as to why sediment should be avoided:

- It is possible for DNA to persist within the sediment for longer than it would if it was floating in the water which could lead to a false positive result i.e. in this case GCN not recently present but present a long time ago
- In some cases sediment can cause inhibition of the PCR analysis used to detect GCN eDNA within samples which could lead to an indeterminate result.
- In some cases sediment can interfere with the DNA extraction procedure resulting in poor recovery of the eDNA which in turn can lead to an indeterminate result.

Algae can make the DNA extraction more difficult to perform so if it can be avoided then this is helpful.

Sometimes samples contain a white precipitate which we have found makes the recovery of eDNA very difficult. This precipitate can be present in such high amounts that it interferes with the eDNA extraction process meaning that we cannot recover the degradation control (nor most likely the eDNA itself) at sufficient levels for the control to be within the acceptable limits for the assay, therefore we have to classify these type of samples as indeterminate.

What do my results mean?

A positive result means that great crested newts are present in the water or have been present in the water in the recent past (eDNA degrades over around 7-21 days).

A negative result means that DNA from the great crested newt has not been detected in your sample.

On occasion an inconclusive result will be issued. This occurs where the DNA from the great crested newt has not been detected but the controls have indicated that either: the sample has been degraded and/or the eDNA was not fully extracted (poor recovery); or the PCR inhibited in some way. This may be due to the water chemistry or may be due to the presence of high levels of sediment in samples which can interfere with the DNA extraction process. A re-test could be performed but a fresh sample would need to be obtained. We have successfully performed re-tests on samples which have had high sediment content on the first collection and low sediment content (through improved sample collection) on the re-test. If water chemistry was the cause of the indeterminate then a re-test would most likely also return an inconclusive result.

The results will be recorded as indeterminate if the GCN result is negative and the degradation result is recorded as:

- 1. evidence of decay meaning that the degradation control was outside of accepted limits
- evidence of degradation or residual inhibition meaning that the degradation control was outside of accepted limits but that this could have been due to inhibitors not being removed sufficiently by the dilution of inhibited samples (according to the technical advice note)

ADAS eDNA Results Sheet: 1040068-Ethos Oxted (01) P a g e | 2 Edition: 01

Appendix 7

Inverterbrate Site Survey of Field off Bluehouse Lane, Oxted, Surrey, 2024

APPENDIX 7

INVERTEBRATE SITE SURVEY OF FIELD OFF BLUEHOUSE LANE, OXTED, SURREY, 2024

Dr. Jonty Denton fres fls mcieem cecol

31 Thorn lane, Four Marks, Hants, GU34 5BX email IontyDenton@aol.com

JUNE 2024

Summary

A survey of terrestrial invertebrates was carried out across field and woodland field north of Bluehouse Lane, Oxted on 29th May 2024.

A total of 106 invertebrate taxa were identified, one of which Small Heath (*Coenonympha pamphilus*) is a Section 41 Priority Species.

The pasture field is largely very species poor and has a low value for invertebrates, grass vetchling and ox-eye daisy were the only potential host species of any value within the sward which is dominated by Yorkshire fog and rye-grass.

EXPERTISE

I have worked as a freelance Ecologist specialising in invertebrates since 1995. I have published over 450 papers and notes on the distribution and ecology of the British invertebrate fauna, and authored *Beetles of Surrey*, and *Water Bugs & Water beetles of Surrey* in the Surrey Wildlife Trust Atlas series. I am county recorder for Surrey for Coleoptera, Heteroptera and Spiders. I have carried out over 150 baseline invertebrate surveys across the County since 1995.

INTRODUCTION

A site assessment of the field north of Bluehouse Lane was commissioned to further elucidate the relative values of the habitats for invertebrate species.



Figure 1. Site plan. Courtesy of Google maps

RAPID ASSESSMENT METHODOLOGY

The site was walked and scores assigned to habitat elements present. The habitat elements and scoring criteria created by Dobson & Fairclough (2021) are summarized below;-

Summary of the 11 habitat elements assessed by IHP survey.

HE1 In all its forms; from decaying wood on/in large trees to woodland floor debris Rotational Management

HE2 Planned or serendipitous; and whether for nature conservation or other purposes Nectar Resources

HE3 As a proxy for nectar- and pollen resources, as assessment of pollen resources is impracticable on a walk-through survey Wet Substrates

HE4 Including marginal, marshy, muddy and seasonally inundated habitats, as well as flushes Open Water Habitats

HE5 The open water element of rivers, lakes, ponds, streams, ditches, etc. Structural Patchwork

HE6 Habitat mosaics, including, but by no means restricted to open mosaic habitats on previously developed land Still Air (S)

HE7 Suntraps and still-air microclimates in open situations; the term 'still air' is used in preference to 'wind breaks' as many rigid wind breaks are likely to produce turbulent air in their lee Still Air (H)

HE8 Humid still-air microclimates in sheltered and shaded situations Connectivity
HE9 Landscape-scale connectivity between the site and external habitats Ecoclines
HE10 A graded transition between two or more broad habitats Bare Earth
HE11 Unshaded bare or sparsely vegetated well-drained substrate, regardless of soil type.

Grading system applied to habitat elements.

Grade Description

Negligible/Absent (E) Habitat element is absent or of insignificant (barely perceptible) quantity.

Minor (D) Habitat element is present but is insufficient quality to qualify as Moderate or above. For example, it may be of extremely limited extent, or very sparsely dispersed. Likely to support common and widespread, generalist species.

Moderate (C) A clear example of the habitat element is present, but which does not qualify as Major. Likely to be of sufficient quality to support a characteristic invertebrate fauna.

Major (B) Good quality examples of each habitat element which do not meet the criteria for

Exceptional. Likely to be a predominant factor in supporting characteristic and specialised invertebrate assemblages. Considerations might include the extent, maturity and historic and current connectivity of the element.

Exceptional (A) Very high-quality examples of the habitat element, including but not restricted to those of potential regional significance. This may be for reasons of intrinsic quality, rarity, vulnerability or the perceived importance of its position in the wider landscape.

INVERTEBRATE SAMPLING

Because it is impracticable to survey all the potential invertebrates within any given site, only specific groups of species were examined during fieldwork. These groups are sufficiently well known as to allow meaningful comparisons to be made with other sites, both locally and nationally. They are also important as indicators of the quality of a site and the habitats present (see Brooks 1993).

Groups covered during the survey were:

- Mollusca (slugs and snails)
- Arachnida (spiders, harvestmen & pseudoscorpions)
- Isopoda (woodlice)
- Thysanura (bristletails)
- Ephemeroptera (mayflies)
- Odonata (dragonflies & damselflies)
- Plecoptera (stoneflies)
- Orthoptera (grasshoppers & crickets)
- Dictyoptera (cockroaches)
- Dermaptera (earwigs)
- Hemiptera-Heteroptera (true-bugs)
- Hemiptera-Homoptera (hoppers)
- Neuroptera (lace-wings)
- Mecoptera (scorpion-flies)
- Lepidoptera (butterflies & moths)
- Trichoptera (caddis flies)
- Diptera (true flies)
- Aculeate Hymenoptera (ants, bees & wasps)
- Coleoptera (beetles)

RESULTS

Weather conditions were sunny and warm on the visit. A total of 105 species of invertebrate were recorded (species list is given in Appendix 2), one of which Small Heath (*Coenonympha pamphilus*) is a Section 41 Priority Species..

RAPID ASSESSMENT

The scores assigned are shown in Appendix 1. The field does not pass the threshold for requirement of further surveys. The site has potential to support Schedule 41 species. Brown hairstreak may utilise the blackthorn growing in open conditions on the southern edge of the woodland and eastern hedgeline.



Figure 2. Looking north from Southwest corner of site.



Figure 2. Looking north across field



Figure 4. Looking northeast through wood



Figure 5. Woodland showing dense bramble understorey



Figure 6. Seasonal pool in woodland

ECOLOGICAL ASSESSMENT

The pasture field is very species poor and has a low value for invertebrates (see figures 2 & 3), the main exception being the presence of a thriving colony of grass feeding small heath butterfly with at least 40 seen across the field, especially along the sheltered southern.

The woodland has old woodland indicators including abundant bluebells, enchanter's nightshade, three-veined sandwort, wood melick and dog's mercury. However, the more open areas are dominated by bramble patches and the thinner woodland along the north edge has abundant cow parsley, with cleavers locally aggressive (See figures 4 and 5). The understorey is well developed with ash, holly, hawthorn, crab apple and some hazel. Small wood is abundant, but the larger trees mainly ash and oaks (<150 years old). There is one larger oak with extensive epicormic growth.

There is a seasonal pool (see figure 6) which was quite full after the recent heavy rains. It is devoid of macrophytes and unlikely to support much of interest.

The peripheral hedges and southern edge of the woodland has some blackthorn which may be utilised by Brown Hairstreak.

Rapid assessment of the field indicates it does not pass the threshold for further surveys. However, it does support a population of small heath which is a schedule 41 species.

REFERENCES

Brooks, S.J. 1993. Joint Committee for the Conservation of British Invertebrates: Guidelines for Invertebrate Surveys. *British Wildlife*, 4(5) 283-287

Dobson, J. & Fairclough, J. (2021). Rapid Assessments of the Potential Value of Invertebrate Habitats: Applications for Planning and Nature Conservation ('Phase 1 for Bugs'). In Practice – Bulletin of the Chartered Institute of Ecology and Environmental Management, 112, pp 44-48.

Hyman, P.S & Parsons, M.S. 1992. *A review of the scarce and threatened Coleoptera of Great Britain*. Part 1. JNCC, Peterborough.

Drake, C.M. Lott, D.A., Alexander, K.N.A. & Webb, J. 2007. Surveying terrestrial and freshwater invertebrates for conservation evaluation. (Natural England Research report (BERR005). Natural England, Sheffield.

APPENDICES

APPENDIX 1. RAPID ASSESSMENT SCORES

Scores in bold are compartments which pass the threshold and would warrant further survey.

Recording compartment	HE1 (decaying wood)	HE2 (rotational management)	HE3 (Nectar)	HE4 (wet substrates)	HE5 (Open water)	HE6 (Patchwork open mosaic)	HE7 (shelter sun traps)	HE8 (shelter damp shaded	HE9 (connectivity	HE10 (ecocline	HE11 (bare ground)
Grassland	E	D	D	Е	E	E	D	E	D	D	E
Woodland	С	D	D	D	D	D	D	D	D	D	E

APPENDIX 2. Species list for 2024

Species	Family	Order	Conservation status
Anyphaena accentuata	Anyphaenidae	Araneae	common
Araneus diadematus	Araneidae	Araneae	common
Araniella cucurbitina	Araneidae	Araneae	common
Nuctenea umbratica	Araneidae	Araneae	common
Erigone atra	Linyphiidae	Araneae	common
Linyphia triangularis	Linyphiidae	Araneae	common
Ero aphana	Mimetidae	Araneae	local
Philodromus albidus	Philodromidae	Araneae	common
Philodromus cespitum	Philodromidae	Araneae	common
Philodromus rufus	Philodromidae	Araneae	local
Tetragnatha extensa	Tetragnathidae	Araneae	common
Tetragnatha montana	Tetragnathidae	Araneae	common
Anelosimus vittatus	Theridiidae	Araneae	common
Paidiscura pallens	Theridiidae	Araneae	common
Misumena vatia	Thomisidae	Araneae	common
Xysticus cristatus	Thomisidae	Araneae	common
Cantharis rufa	Cantharidae	Coleoptera	common
Malthodes minimus	Cantharidae	Coleoptera	common
Clytus arietis	Cerambycidae	Coleoptera	common
Grammoptera ruficornis	Cerambycidae	Coleoptera	common
Bruchus loti	Chrysomelidae	Coleoptera	common
Coccinella septempunctata	Coccinellidae	Coleoptera	common
Rhyzobius chrysomeloides	Coccinellidae	Coleoptera	common

Rhyzobius litura	Coccinellidae	Coleoptera	common
Tytthaspis sedecimpunctata	Coccinellidae	Coleoptera	common
Curculio glandium	Curculionidae	Coleoptera	common
Sitona lineatus	Curculionidae	Coleoptera	common
Strophosoma melanogrammum	Curculionidae	Coleoptera	common
Dasytes aeratus	Dasytidae	Coleoptera	common
Malachius bipustulatus	Malachiidae	Coleoptera	common
Meligethes flavimanus	Nitidulidae	Coleoptera	common
Oedemera lurida	Oedemeridae	Coleoptera	common
Oedemera nobilis	Oedemeridae	Coleoptera	common
Hemicoelus fulvicorne	Ptinidae	Coleoptera	common
Pyrochroa serraticornis	Pyrochroidae	Coleoptera	common
Tatianaerhynchites aequatus	Rhynchitidae	Coleoptera	common
Anaspis fasciata	Scraptiidae	Coleoptera	common
Anaspis maculata	Scraptiidae	Coleoptera	common
Tachyporus hypnorum	Staphylinidae	Coleoptera	common
Forficula auricularia	Forficulidae	Dermaptera	common
Calliphora vomitoria	Calliphoridae	Diptera	common
Lucilia sericata	Calliphoridae	Diptera	common
Dasineura fraxini	Cecidomyiidae	Diptera	common
Lonchoptera lutea	Lonchopteridae	Diptera	common
Scathophaga stercoraria	Scathophagidae	Diptera	common
Episyrphus balteatus	Syrphidae	Diptera	common
Eristalis arbustorum	Syrphidae	Diptera	common
Eristalis pertinax	Syrphidae	Diptera	common
Eupeodes corollae	Syrphidae	Diptera	common
Eupeodes luniger	Syrphidae	Diptera	common
Myathropa florea	Syrphidae	Diptera	common
Xylota segnis	Syrphidae	Diptera	common
Philaenus spumarius	Aphrophoridae	Hemiptera	common
Iassus lanio	Cicadellidae	Hemiptera	common
Ledra aurita	Cicadellidae	Hemiptera	local
Tachycixius pilosus	Cixiidae	Hemiptera	common
Coreus marginatus	Coreidae	Hemiptera	common
Closterotomus trivialis	Miridae	Hemiptera	common
Cyllecoris histrionius	Miridae	Hemiptera	common
Deraeocoris lutescens	Miridae	Hemiptera	common
Dryophilocoris			
flavoquadrimaculatus	Miridae	Hemiptera	common
Harpocera thoracica	Miridae	Hemiptera	common
Miris striatus	Miridae	Hemiptera	common
Phylus melanocephalus	Miridae	Hemiptera	common
Psallus assimilis	Miridae	Hemiptera	common
Psallus perrisi	Miridae	Hemiptera	common
Psallus varians	Miridae	Hemiptera	common

Rhabdomiris striatellus	Miridae	Hemiptera	common
Palomena prasina	Pentatomidae	Hemiptera	common
Pentatoma rufipes	Pentatomidae	Hemiptera	common
Psyllopsis fraxini	Psyllidae	Hemiptera	common
Apis mellifera	Apidae	Hymenoptera	common
Bombus lucorum	Apidae	Hymenoptera	common
Bombus pascuorum	Apidae	Hymenoptera	common
Bombus terrestris	Apidae	Hymenoptera	common
Arge cyanocrocea	Argidae	Hymenoptera	common
Lasius flavus	Formicidae	Hymenoptera	common
Lasius niger	Formicidae	Hymenoptera	common
Myrmica ruginodis	Formicidae	Hymenoptera	common
Lasioglossum morio	Halictidae	Hymenoptera	common
Armadillidium vulgare	Armadillidiidae	Isopoda	common
Philoscia muscorum	Philosciidae	Isopoda	common
Anthophila fabriciana	Choreutidae	Lepidoptera	common
Camptogramma bilineata	Geometridae	Lepidoptera	common
Celastrina argiolus	Lycaenidae	Lepidoptera	common
Favonius quercus	Lycaenidae	Lepidoptera	local
			Section 41 Priority
Coenonympha pamphilus	Nymphalidae	Lepidoptera	Species; VU
Pararge aegeria	Nymphalidae	Lepidoptera	common
Vanessa atalanta	Nymphalidae	Lepidoptera	common
Alabonia geoffrella	Oecophoridae	Lepidoptera	common
Gonepteryx rhamni	Pieridae	Lepidoptera	common
Pieris rapae	Pieridae	Lepidoptera	common
Acleris forsskaleana	Tortricidae	Lepidoptera	common
Grapholita compositella	Tortricidae	Lepidoptera	common
Tortrix viridana	Tortricidae	Lepidoptera	common
Lithobius forficatus	Lithobiidae	Lithobiomorpha	common
Enallagma cyathigerum	Coenagrionidae	Odonata	common
Pyrrhosoma nymphula	Coenagrionidae	Odonata	common
Chorthippus brunneus	Acrididae	Orthoptera	common
Meconema thalassinum	Meconematidae	Orthoptera	common
Leptophyes punctatissima	Phaneropteridae	Orthoptera	common
Pholidoptera griseoaptera	Tettigoniidae	Orthoptera	common
Valenzuela flavidus	Caeciliusidae	Psocoptera	common
Arion subfuscus	Arionidae	Pulmonata	common
Monacha cantiana	Hygromiidae	Pulmonata	common
Lehmannia marginata	Limacidae	Pulmonata	common
Aegopinella nitidula	Oxychilidae	Pulmonata	common

Page left blank intentionally.

Appendix 8

Chichele Road Oxted BNG Assessment Habitat Management and Monitoring Report



Monitoring Plan

Ecosupport Ltd K4 Keppel, Daedalus Park, Lee-on-the-Solent PO13 9FX

info@ecosupport.co.uk



Report	Biodiversity Net Gain Assessment, Management and Monitoring Plan
Site Name	Land at Chichele Road, Oxted
Author(s)	Gareth Ainscough MSc ACIEEM
Checked by	Adam Jessop MSc MCIEEM
Client	Cala Homes Ltd.
Date of Issue	01/02/2024
Status	For client review

Table of Contents

1.1 BACKGROUND 1.2 SITE LOCATION AND DESCRIPTION 1.3 DEVELOPMENT PROPOSALS 2.0 METHODOLOGY 2.1 HABITAT ASSESSMENT 2.2 HABITAT DISTINCTIVENESS 2.3 HABITAT CONDITION 2.4 LIMITATIONS 3.0 EXISTING HABITATS AND DEVELOPMENT PROPOSALS 3.0.1 g4 - Modified Grassland 3.0.2 h3d - Bramble Scrub 3.0.3 h3h - Mixed Scrub 3.0.3 h3h - Mixed Scrub 3.0.4 u1b - Developed Land; Sealed Surface 3.0.6 v1b - Developed Land; Sealed Surface 3.0.7 h2b - Non-native and Ornamental Hedgerow. 3.1 NON-LINEAR HABITATS 3.2 LINEAR HABITATS 4.0 PROPOSED CREATED HABITATS & NET GAIN ASSESSMENT 4.1 Habitat Enhancement 4.1.3 Habitat Creation 4.1.4 Habitat Creation 4.2 METRIC CALCULATION 4.3 OPF-SETTING 4.3.1 Option 1: Purchase of Biodiversity Units / Credits 4.3.2 Option 2: Bespoke Enhancement of Land to the east of Chalkpit Lane 4.3.2.1 Off-site Habitat Creation 4.3.2.1 Off-site Habitat Creation 4.3.2.2 Off-site Habitat Enhancement 4.3.2.1 Off-site Habitat Creation 4.3.2.1 Off-site Habitat Creation 4.3.2.2 Off-site Habitat Creation 4.3.2.3 Off-site Habitat Creation 4.3.2.4 Off-site Metric Calculation	4 5 7 7 7 8 8 10 10 10 10 10
1.2 SITE LOCATION AND DESCRIPTION. 1.3 DEVELOPMENT PROPOSALS. 2.0 METHODOLOGY	4 5 7 7 7 8 8 10 10 10 10 10
2.0 METHODOLOGY 2.1 HABITAT ASSESSMENT 2.2 HABITAT DISTINCTIVENESS 2.3 HABITAT CONDITION. 2.4 LIMITATIONS 3.0 EXISTING HABITATS AND DEVELOPMENT PROPOSALS 3.0.1 g4 — Modified Grassland. 3.0.2 h3d — Bramble Scrub. 3.0.3 h3h - Mixed Scrub. 3.0.3 h3h - Mixed Scrub. 3.0.4 u1b - Developed Land; Sealed Surface. 3.0.4 u1b - Developed Land; Sealed Surface. 3.0.6 h2a — Native Hedgerow. 3.0.7 h2b — Non-native and Ornamental Hedgerow. 3.1 NON-LINEAR HABITATS. 3.2 LINEAR HABITATS. 4.0 PROPOSED CREATED HABITATS & NET GAIN ASSESSMENT. 4.1 Habitat Retention. 4.1.2 Habitat Enhancement 4.1.3 Habitat Creation. 4.2 METRIC CALCULATION. 4.3 OFF-SETTING. 4.3.1 Option 1: Purchase of Biodiversity Units / Credits 4.3.2 Option 2: Bespoke Enhancement of Land to the east of Chalkpit Lane. 4.3.2.1 Off-site Baseline. 4.3.2.1 Off-site Habitat Creation.	5 7 7 7 8 8 8 10 10 10 10 10
2.1 HABITAT ASSESSMENT 2.2 HABITAT DISTINCTIVENESS 2.3 HABITAT CONDITION. 2.4 LIMITATIONS. 3.0 EXISTING HABITATS AND DEVELOPMENT PROPOSALS. 3.0.1 g4 - Modified Grassland. 3.0.2 h3d - Bramble Scrub. 3.0.3 h3h - Mixed Scrub. 3.0.3 h3h - Mixed Scrub. 3.0.4 u1b - Developed Land; Sealed Surface. 3.0.4 u1b - Developed Land; Sealed Surface. 3.0.7 h2b - Non-native and Ornamental Hedgerow. 3.1 NON-LINEAR HABITATS. 3.2 LINEAR HABITATS. 4.1 OPROPOSED CREATED HABITATS & NET GAIN ASSESSMENT. 4.1 Habitat Retention. 4.1.2 Habitat Enhancement. 4.1.3 Habitat Creation. 4.2 METRIC CALCULATION. 4.3 OFF-SETTING. 4.3.1 Option 1: Purchase of Biodiversity Units / Credits. 4.3.2 Off-site Baseline. 4.3.2.2 Off-site Habitat Enhancement. 4.3.2.2 Off-site Habitat Enhancement. 4.3.2.3 Off-site Habitat Enhancement. 4.3.2.3 Off-site Habitat Enhancement.	7 7 7 8 8 8 10 10 10 10
2.1 HABITAT ASSESSMENT 2.2 HABITAT DISTINCTIVENESS 2.3 HABITAT CONDITION. 2.4 LIMITATIONS. 3.0 EXISTING HABITATS AND DEVELOPMENT PROPOSALS. 3.0.1 g4 - Modified Grassland. 3.0.2 h3d - Bramble Scrub. 3.0.3 h3h - Mixed Scrub. 3.0.3 h3h - Mixed Scrub. 3.0.4 u1b - Developed Land; Sealed Surface. 3.0.6 h2a - Native Hedgerow. 3.0.7 h2b - Non-native and Ornamental Hedgerow. 3.1 NON-LINEAR HABITATS. 3.2 LINEAR HABITATS. 4.0 PROPOSED CREATED HABITATS & NET GAIN ASSESSMENT. 4.1 ON-SITE PROPOSALS. 4.1.1 Habitat Retention. 4.1.2 Habitat Enhancement. 4.1.3 Habitat Creation. 4.2 METRIC CALCULATION. 4.3 OFF-SETTING. 4.3.1 Option 1: Purchase of Biodiversity Units / Credits. 4.3.2 Option 2: Bespoke Enhancement of Land to the east of Chalkpit Lane. 4.3.2.1 Off-site Baseline. 4.3.2.2 Off-site Habitat Enhancement. 4.3.2.3 Off-site Habitat Enhancement.	7 7 8 8 8 10 10 10 10
2.2 HABITAT DISTINCTIVENESS 2.3 HABITAT CONDITION 2.4 LIMITATIONS 3.0 EXISTING HABITATS AND DEVELOPMENT PROPOSALS 3.0.1 g4 - Modified Grassland 3.0.2 h3d - Bramble Scrub 3.0.3 h3h - Mixed Scrub 3.0.3 h3h - Mixed Scrub 3.0.4 u1b - Developed Land; Sealed Surface 3.0.4 u1b - Developed Land; Sealed Surface 3.0.7 h2b - Non-native and Ornamental Hedgerow 3.1 NON-LINEAR HABITATS 3.2 LINEAR HABITATS 4.0 PROPOSED CREATED HABITATS & NET GAIN ASSESSMENT 4.1 ON-SITE PROPOSALS 4.1.1 Habitat Retention 4.1.2 Habitat Enhancement 4.1.3 Habitat Creation 4.2 METRIC CALCULATION 4.3 OFF-SETTING 4.3.1 Option 1 : Purchase of Biodiversity Units / Credits 4.3.2 Option 2 : Bespoke Enhancement of Land to the east of Chalkpit Lane 4.3.2.1 Off-site Baseline 4.3.2.2 Off-site Habitat Enhancement 4.3.2.3 Off-site Habitat Enhancement 4.3.2.3 Off-site Habitat Enhancement 4.3.2.3 Off-site Habitat Enhancement	7 7 8 8 8 10 10 10
2.3 HABITAT CONDITION. 2.4 LIMITATIONS. 3.0 EXISTING HABITATS AND DEVELOPMENT PROPOSALS. 3.0.1 g4 - Modified Grassland	7 8 8 8 10 10 10 10 10
2.4 LIMITATIONS 3.0 EXISTING HABITATS AND DEVELOPMENT PROPOSALS 3.0.1 g4 - Modified Grassland	8 8 8 10 10 10 10
3.0 EXISTING HABITATS AND DEVELOPMENT PROPOSALS 3.0.1 g4 - Modified Grassland	8 8 8 10 10 10 10
3.0.1 g4 – Modified Grassland 3.0.2 h3d – Bramble Scrub 3.0.3 h3h - Mixed Scrub 3.0.3 h3a – Blackthorn Scrub 3.0.4 u1b - Developed Land; Sealed Surface 3.0.6 h2a – Native Hedgerow 3.0.7 h2b – Non-native and Ornamental Hedgerow 3.1 NON-LINEAR HABITATS 3.2 LINEAR HABITATS 4.0 PROPOSED CREATED HABITATS & NET GAIN ASSESSMENT 4.1 ON-SITE PROPOSALS 4.1.1 Habitat Retention 4.1.2 Habitat Enhancement 4.1.3 Habitat Creation 4.2 METRIC CALCULATION 4.3 OFF-SETTING 4.3.1 Option 1: Purchase of Biodiversity Units / Credits 4.3.2 Option 2: Bespoke Enhancement of Land to the east of Chalkpit Lane 4.3.2.1 Off-site Baseline 4.3.2.2 Off-site Habitat Enhancement 4.3.2.3 Off-site Habitat Enhancement	8 8 10 10 10
3.0.2 h3d – Bramble Scrub	8 10 10 10
3.0.2 h3d – Bramble Scrub	8 10 10 10
3.0.3 h3a — Blackthorn Scrub 3.0.4 u1b - Developed Land; Sealed Surface 3.0.6 h2a — Native Hedgerow 3.0.7 h2b — Non-native and Ornamental Hedgerow 3.1 NON-LINEAR HABITATS 3.2 LINEAR HABITATS 4.0 PROPOSED CREATED HABITATS & NET GAIN ASSESSMENT 4.1 ON-SITE PROPOSALS 4.1.1 Habitat Retention 4.1.2 Habitat Enhancement 4.1.3 Habitat Creation 4.2 METRIC CALCULATION 4.3 OFF-SETTING 4.3.1 Option 1 : Purchase of Biodiversity Units / Credits 4.3.2 Option 2 : Bespoke Enhancement of Land to the east of Chalkpit Lane 4.3.2.1 Off-site Baseline 4.3.2.3 Off-site Habitat Enhancement 4.3.2.3 Off-site Habitat Enhancement	10 10 10
3.0.4 u1b - Developed Land; Sealed Surface 3.0.6 h2a - Native Hedgerow 3.0.7 h2b - Non-native and Ornamental Hedgerow 3.1 NON-LINEAR HABITATS 3.2 LINEAR HABITATS 4.0 PROPOSED CREATED HABITATS & NET GAIN ASSESSMENT 4.1 On-Site Proposals 4.1.1 Habitat Retention 4.1.2 Habitat Enhancement 4.1.3 Habitat Creation 4.2 METRIC CALCULATION 4.3 OFF-SETTING 4.3.1 Option 1: Purchase of Biodiversity Units / Credits 4.3.2 Option 2: Bespoke Enhancement of Land to the east of Chalkpit Lane 4.3.2.1 Off-site Baseline 4.3.2.2 Off-site Habitat Enhancement 4.3.2.3 Off-site Habitat Enhancement 4.3.2.3 Off-site Habitat Creation	10 10 10
3.0.6 h2a — Native Hedgerow 3.0.7 h2b — Non-native and Ornamental Hedgerow 3.1 NON-LINEAR HABITATS 3.2 LINEAR HABITATS 4.0 PROPOSED CREATED HABITATS & NET GAIN ASSESSMENT 4.1 ON-SITE PROPOSALS 4.1.1 Habitat Retention 4.1.2 Habitat Enhancement 4.1.3 Habitat Creation 4.2 METRIC CALCULATION 4.3 OFF-SETTING 4.3.1 Option 1: Purchase of Biodiversity Units / Credits 4.3.2 Option 2: Bespoke Enhancement of Land to the east of Chalkpit Lane 4.3.2.1 Off-site Baseline 4.3.2.2 Off-site Habitat Enhancement 4.3.2.3 Off-site Habitat Enhancement 4.3.2.3 Off-site Habitat Creation	10 10
3.0.7 h2b — Non-native and Ornamental Hedgerow. 3.1 NON-LINEAR HABITATS. 3.2 LINEAR HABITATS. 4.0 PROPOSED CREATED HABITATS & NET GAIN ASSESSMENT. 4.1 ON-SITE PROPOSALS. 4.1.1 Habitat Retention. 4.1.2 Habitat Enhancement. 4.1.3 Habitat Creation. 4.2 METRIC CALCULATION. 4.3 OFF-SETTING. 4.3.1 Option 1: Purchase of Biodiversity Units / Credits. 4.3.2 Option 2: Bespoke Enhancement of Land to the east of Chalkpit Lane. 4.3.2.1 Off-site Baseline. 4.3.2.2 Off-site Habitat Enhancement. 4.3.2.3 Off-site Habitat Creation.	10
3.1 NON-LINEAR HABITATS. 3.2 LINEAR HABITATS. 4.0 PROPOSED CREATED HABITATS & NET GAIN ASSESSMENT. 4.1 ON-SITE PROPOSALS. 4.1.1 Habitat Retention. 4.1.2 Habitat Enhancement 4.1.3 Habitat Creation. 4.2 METRIC CALCULATION. 4.3 OFF-SETTING. 4.3.1 Option 1: Purchase of Biodiversity Units / Credits 4.3.2 Option 2: Bespoke Enhancement of Land to the east of Chalkpit Lane. 4.3.2.1 Off-site Baseline. 4.3.2.2 Off-site Habitat Enhancement 4.3.2.3 Off-site Habitat Creation.	
4.0 PROPOSED CREATED HABITATS & NET GAIN ASSESSMENT 4.1 ON-SITE PROPOSALS. 4.1.1 Habitat Retention. 4.1.2 Habitat Enhancement 4.1.3 Habitat Creation. 4.2 METRIC CALCULATION. 4.3 OFF-SETTING 4.3.1 Option 1 : Purchase of Biodiversity Units / Credits 4.3.2 Option 2 : Bespoke Enhancement of Land to the east of Chalkpit Lane. 4.3.2.1 Off-site Baseline. 4.3.2.2 Off-site Habitat Enhancement 4.3.2.3 Off-site Habitat Creation	
4.1 ON-SITE PROPOSALS	12
4.1 On-Site Proposals	17
4.1.1 Habitat Retention 4.1.2 Habitat Enhancement	26
4.1.2 Habitat Enhancement 4.1.3 Habitat Creation	26
4.1.3 Habitat Creation	26
4.2 METRIC CALCULATION	26
4.3 OFF-SETTING	28
4.3.1 Option 1 : Purchase of Biodiversity Units / Credits	37
4.3.2 Option 2 : Bespoke Enhancement of Land to the east of Chalkpit Lane	37
4.3.2 Option 2 : Bespoke Enhancement of Land to the east of Chalkpit Lane	37
4.3.2.1 Off-site Baseline	
4.3.2.3 Off-site Habitat Creation	
• • • • • • • • • • • • • • • • • • • •	41
4.3.2.4 Off-site Metric Calculation	41
	44
4.4 Overall Metric Calculation	45
5.0 HABITAT MANAGEMENT	46
5.1 Protection of Retained Habitats	46
5.2 Other Neutral Grassland	46
5.2.1 Proposed Planting	46
5.2.2 Management	
5.3 Modified Grassland	
5.3.1 Proposed Planting	47
5.3.2 Management	
5.4 Individual (Urban) Trees	47
5.4.1 Proposed Planting	

5	.0 REFERENCES	53
	3.10 IVIANAGEMENT KESPONSIBILITIES	52
	5.10 Management Responsibilities	E2
	5.9 Post-Construction Habitat Creation	52
	5.8 Safeguarding	51
	5.7 COMPLIANCE CHECK	
	5.6.1 Proposed Planting	
	5.6 HEDGEROWS	
	5.5.3 Management	
	5.5.2 Proposed Planting	
	5.5.1 Considerations for Construction	48
	5.5 SUDs	48
	5.4.2 Management	48

1.0 INTRODUCTION

1.1 Background

Ecosupport Ltd. were commissioned by Cala Homes Ltd to undertake a Biodiversity Net Gain Assessment at the 'Land at Chichele Road, Oxted' and detail the results of this assessment within a Habitat Management and Monitoring Plan.

The purpose of the Biodiversity Net Gain (BNG) assessment is to quantify the biodiversity value of the site prior to its development, and the predicted value post development. This is measured in biodiversity units, calculated according to the habitats present based on their size, distinctiveness and condition. This enables the quantitative calculation of the predicted change in biodiversity value as a result of the proposed development, with the objective of achieving a net gain in biodiversity.

This report will also address how habitats will be enhanced and created to achieve a net gain in biodiversity units and how these habitats will be managed and monitored for at least 30 years. A comprehensive management strategy will be included following the finalisation of the offsetting strategy. The following points will be covered (DEFRA, 2023a):

- How off-site gains and / or significant on-site enhancements will be managed, taking into account any legal restrictions and requirements,
- When and how habitats will be monitored,
- When and how monitoring results will be reported,
- When and how management proposals will be reviewed,
- How habitats will be restored if the management plan is not working.

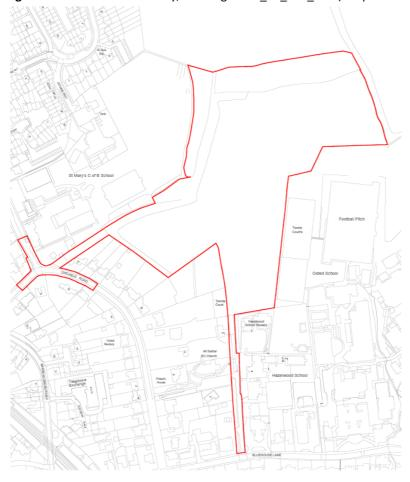
This report should be read in conjunction with the associated Environmental Statement (Ethos, 2023)

N.B. It is anticipated that this document will be amended to include a comprehensive management plan upon finalisation of the proposed offsetting scheme and landscape plans.

1.2 Site Location and Description

The site comprises a parcel of managed grassland and woodland located to the east of Chichele Road, Oxted, RH8 0AB (centred on OS grid reference TQ394 534) (Fig 1). The site is located along the northern boundary of Oxted, within a larger area of managed grassland fields situated between residential dwellings to the south and bounded by the M25 to the north. The site is bounded by St Mary's C of E School to the west, with Oxted & Caterham Academy situated along the site's eastern boundary. The sites northern boundary comprises of a sizable area of deciduous woodland, with open grassland habitat situated beyond the site to the north.

Figure 1. Site red line boundary, drawing NoCB_36_313_000 (Cooper Baillie, 2023).



1.3 Development Proposals

The proposals entail the development of 116 residential dwellings including affordable housing with associated access, car parking, soft landscaping and play provision (**Fig 2**).

Figure 2. Proposed site layout, Drawing No CB_36_313_001 (Cooper Baille, 2023)



2.0 METHODOLOGY

The methodology for the assessment follows the Natural England Statutory Biodiversity Metric habitat condition assessment protocols and uses the Statutory Biodiversity Metric calculation tool to calculate biodiversity losses and gains (DEFRA, 2023b).

2.1 Habitat Assessment

Habitats on site pre-development were identified in accordance with the categories specified for a UK Habitats survey using Habitat Definitions Version 2.0 (UKHab Ltd., 2023). This was chosen as an appropriate habitat categorisation system as it fits within the Statutory Biodiversity Metric calculation. The habitat definitions used were based on those identified during the updated walkover on the 18th January 2024. Whilst the onsite habitats were identified to be broadly similar to those reported within the 'Land at Chichele Road, Oxted: Environmental Statement' (Ethos, 2023), some changes to the habitat classifications were made following the updated site walkover. An updated summary of the existing habitats has been included within this report.

A condition assessment, in line with the Statutory Biodiversity Metric Technical Annex 1, was carried out on site by Gareth Ainscough MSc ACIEEM, Project Ecologist with Ecosupport, on the 18th January 2024. The area of identified habitats is calculated in hectares (ha), ignoring linear features or ditches (the area is measured to the centre line of such features). The length of linear features is measured separately in kilometres (km). The dominant habitat type was selected, according to those defined by UKHab Ltd (2023). Where there was disparity between the UK classification for habitat type and those present within the Statutory Biodiversity Metric calculator tool, this was noted within the condition assessment tables.

2.2 Habitat Distinctiveness

Each habitat was assigned a score for distinctiveness, according to the Statutory Biodiversity Metric calculator tool (DEFRA, 2023b). This ranged from poor - high for most habitats, or not applicable (e.g. developed land; sealed surface). Using the tool, habitats were assigned a score based on their distinctiveness.

2.3 Habitat Condition

The condition of each habitat was assessed following criteria set out in the Statutory Biodiversity Metric Technical Annex 1 (DEFRA, 2023b), which includes detailed assessment criteria for different habitats. Full results of the condition assessments can be found within Section 3.0. The condition of each habitat was assessed individually on site, but was found to be the same for each type across the site. Therefore, the results of the habitat condition for each habitat are grouped together for each habitat.

2.4 Limitations

Whilst there were not considered to be any significant limitations on the results of the habitat survey, the proposed access route along the sites western boundary from Chichele road was not fully accessible due to the dense scrub habitat present at this location. Despite the condition assessment being conducted outside of the optimal season for vascular flowering plants, given the nature of the habitat types present and the species recorded, this is not considered to have affected the accuracy of the site's valuation.

3.0 EXISTING HABITATS AND DEVELOPMENT PROPOSALS

The habitats on site were categorised according to UK Hab Ltd. Habitat Definitions Version 2.0 (2023) as listed below (please refer to the baseline habitats map appended for information on the locations of these habitats on site).

N.B. The woodland copse located along the northern boundary of the site is situated beyond the footprint of the development and will not be impacted by the proposed work as a result and therefore has been excluded from this assessment. Furthermore, appropriate barriers in the form of fencing and buffer planting will be implemented along the northern boundary of the development to ensure that this habitat type is protected from potential future damage generated by the future residents of the proposed dwellings.

- g4 Modified Grassland (108)
- h3d Bramble Scrub (16, 517)
- h3h Mixed Scrub (50)
- h3a Blackthorn Scrub
- u1b Developed Land; Sealed Surface (800)
- h2a Native hedgerow (11)
- h2b Non-native and Ornamental Hedgerow (11)

Secondary Codes

11 – Hedgerow with trees 16 – Tall Forbs 50 - Ditch 33 – Line of trees

108 – Frequently Mown 517 - Recent Management

800 - Road

3.0.1 q4 – Modified Grassland

The majority of the site comprised of g4 modified grassland which is evidently maintained to a short sward height (Fig 3). Grassland species noted within this habitat type included Yorkshire Hog (Holcus lanatus), Cock's Foot (Dactylis glomerata), Common Bent (Agrostis capillaris), Cranesbill spp (Geranium spp.), Ribwort Plantain (Plantago lanceolata), Creeping Buttercup (Ranunculus repens), Ragwort (Jacobaea vulgaris), Hawkbits (Leontodon spp), Oxeye Daisy (Leucanthemum vulgare), Soft Rush (Juncus effusus) and common vetch (Vicia sativa).

3.0.2 h3d – Bramble Scrub

Bramble (Rubus fruticosus) dominated scrub was noted growing along the field boundaries nearby the southern site access, with another recently managed section situated within the western corner of the site nearby the proposed access route from Chichele Road. In addition to Bramble, tall forb species were noted including Common Nettle (Urtica dioica), Common Hogweed (Heracleum sphondylium), Cleavers (Galium aparine) alongside Ivy (Hedera helix).

h3h - Mixed Scrub

In addition to the proposed access road from Chichele Road (Fig 6), patches of mixed scrub habitat were recorded along the grassland boundaries and adjacent to the woodland habitat present within the northern portion of the site. Species recorded within this habitat included Dog Rose (Rosa canina), Bramble, Oak (Quercus robur), Silver Birch (Betula pendula), Hazel (Corylus avellana), Hawthorn

(*Crataegus monogyna*), Buddliea (*Buddleja davidii*), Willow (*Salix* sp.) and Wild Cherry (*Prunus avium*). A small ditch was noted running along the boundary within this habitat type situated in the western portion of the site. Whilst largely dry, some isolated sections filled with water were noted during the survey.

Figure 3. Modified grassland present throughout the central portion of the site, taken from the sites southern boundary facing north (January 2024).



Figure 4. Blackthorn scrub habitat situated along the western boundary of the site, taken from the sites western boundary facing north-east (January, 2024).



3.0.3 h3a – Blackthorn Scrub

Following the updated walkover survey a section of scrub habitat situated within the western portion of the site was reclassified from Mixed Scrub to Blackthorn scrub, due to the dominance of Blackthorn (*Prunus spinosa*) growth noted in this area. Bramble was also noted within this area (**Fig 4**).

3.0.4 u1b - Developed Land ; Sealed Surface

Small areas of tarmac road situated along the proposed access routes to the site from Chichele Road to the west and Bluehouse Lane to the south were classified as u1b developed lane; sealed surface.

3.0.6 h2a – Native Hedgerow

A number of hedgerows were situated along the site boundaries, which were noted to be in similar in composition to what was identified by the previous survey undertaken by Ethos (2023):

"H1 — native hedgerow contained at the eastern boundary of the Site, which includes mature Hawthorn, Field Maple (Acer campestre), Oak, Hazel, Blackthorn and Bramble;

H4 and H6 – native hedgerow contained at the southern area of the Site. The species include: Hawthorn, Wild Cherry, Hazel, Dogwood (Cornus sanguinea), Blackthorn and Beech (Fagus sylvatica). The understory contained Bramble, Common Nettle and Hogweed; and

H7 – native hedgerow located at the south-western boundary of the Site, comprised of a hedgerow containing Field Maple and Beech." (Ethos, 2023)

Native hedgerow with trees

"H2 – hedgerow with trees along the east boundary of the Site. Species present include Hawthorn, Blackthorn, Ash (Fraxinus excelsior), Bramble, Hazel, Oak and Field Maple." (Ethos, 2023) (Fig 5)

3.0.7 h2b – Non-native and Ornamental Hedgerow

H3 – A mature non-native leylandii (*Cupressus x leylandii*) hedgerow was noted growing along the eastern boundary adjacent to the southern access road.

Figure 5. Image showing a section of native hedgerow 'H2' present along the sites eastern boundary (January 2024).



Figure 6. Image showing a section of the mixed scrub habitat situated within the proposed access road from Chichele Road (January 2024).



The following sections provide the condition assessment undertaken with reference to the Statutory Biodiversity Metric Technical Annex 1 (Defra, 2023b).

3.1 Non-linear Habitats

The following tables (**Tables 1 – 5**) outline the condition assessments undertaken on the 18^{th} January 2024 for the non-linear habitats on site. The habitat types which were not subject to a condition assessment included Bramble Scrub (P3), artificial unvegetated; unsealed surface (P1 and P6) and buildings as they have a predetermined condition of 'condition assessment N/A' or 'N/A – Other' under current guidance within The Statutory Metric. Where condition criteria have been failed, further information on this (i.e. the justification) has been provided in the relevant habitat table.

Table 1. Condition assessment of the modified grassland in the central field on site.

		rassland comprising the central field on site.	
Map location		assiand comprising the central field off site.	
Area	4.28ha		
Distinctiveness	Low		
UK Hab Habitat	g4 – Modifi	ed Grassland	
Type UKHab Map	P5		
UKHab Map Parcel ID	22		
Condition	Poor condit	ion (score 1): Fails essential criterion A.	
		, , , , , , , , , , , , , , , , , , , ,	
	Item	Condition Assessment Criteria	Pass/Fail
		There are 6-8 vascular plant species per m ² present,	Fail – quadrats
		including at least 2 forbs (these may include those listed in	were randomly
		Footnote 1). Note - this criterion is essential for achieving	placed across the
		Moderate or Good condition.	field on average
			this field
		Where the vascular plant species present are	supported less
	_	characteristic of medium, high or very high distinctiveness	than 6 species per
		grassland, or there are 9 or more of these characteristic	m².
		species per m ² (excluding those listed in Footnote 1),	
		please review the full UKHab description to assess whether	
		the grassland should instead be classified as a higher	
		distinctiveness grassland. Where a grassland is classed as	
		medium, high, or very high distinctiveness, please use the	
		relevant condition sheet.	
		Sward height is varied (at least 20% of the sward is less	-
	ll _B	than 7 cm and at least 20% is more than 7 cm) creating	
		microclimates which provide opportunities for vertebrates	
		and invertebrates to live and breed.	
		Any scrub present accounts for less than 20% of the total	-
		grassland area. (Some scattered scrub such as bramble	
		Rubus fruticosus agg. may be present).	
	С		
		Note - patches of scrub with continuous (more than 90%)	
		cover should be classified as the relevant scrub habitat	
		type.	
		Physical damage is evident in less than 5% of total	-
		grassland area. Examples of physical damage include	
	D	excessive poaching, damage from machinery use or	
		storage, erosion caused by high levels of access, or any	
		other damaging management activities.	
		Cover of bare ground is between 1% and 10%, including	-
	E	localised areas (for example, a concentration of rabbit	
		warrens).	

F	Cover of bracken Pteridium aquilinum is less than 20%.	-	
G	There is an absence of invasive non-native plant species (as listed on Schedule 9 of WCA).	-	
Criterio Moder X Poor co	condition (3): Passes 6 or 7 criteria including passing esson A rate condition (2): Passes 4 or 5 criteria including passin rate condition (1): "Passes 3 or fewer criteria; 4 - 6 criteria (excluding criterion A)"		ı A

 Table 2. Condition assessment of the mixed scrub habitat located along the south-western boundary of the site.

Map location	Mixed scrub	strip situated along the sites south-western boundary	·
Area	0.013ha		
Distinctiveness	Medium		
UK Hab Habitat	h3h – Mixed	d Scrub	
Туре			
UKHab Map	P9		
Parcel ID			
Condition	Poor condit	ion (score 1): Passes 2 or fewer criteria	
	Item	Condition Assessment Criteria	Pass/Fail
	iteiii	The scrub is a good representation of the habitat type it	Pass
		has been identified as, based on its UKHab description	1 433
		(where in its natural range). The appearance and	
		composition of the vegetation closely matches the	
		characteristics of the specific scrub type.	
	A	, ,,	
		At least 80% of the scrub is native, and there are at least	
		three native woody species, with no single species	
		comprising more than 75% of the cover (except Hazel,	
		Common Juniper, Sea Buckthorn or Box, which can be up	
		to 100% cover).	
	l I B	Seedlings, saplings, young shrubs and mature (or ancient	Pass
		or veteran) shrubs are all present.	
			Fail – Presence of
		There is an absence of invasive non-native plant species (as	Schedule 9 listed
	С	listed on Schedule 9 of the WCA) and species indicative of	species
		sub-optimal condition make up less than 5% of ground cover.	Cotoneaster horizontalis
		Cover.	recorded
			Fail - Scrub
			represents a
		The scrub has a well-developed edge with scattered scrub	narrow margin
	D	and tall grassland and or forbs present between the scrub	along the
		and adjacent habitat.	modified
			grassland
			boundary
		There are clearings, glades or rides present within the	<i>Fail</i> – Scrub
	E	scrub, providing sheltered edges.	represents a
		Scrab, providing sheltered edges.	narrow margin

	along modified grassland boundary	the	
Good condition (3): Passes 5 criteria			
Moderate condition (2): Passes 3 or 4 criteria			
Poor condition (1): "Passes 2 or fewer criteria;			

Table 3. Condition assessment of the mixed scrub habitat located along the north-western boundary of the site.

Map location		f the mixed scrub habitat located along the north-western strip situated along the sites north-western boundary	,
Area	0.09ha		
Distinctiveness	Medium		
UK Hab Habitat Type	h3h – Mixed	d Scrub	
UKHab Map Parcel ID	P7		
Condition	Moderate c	ondition (score 2): Passes 3 or 4 criteria	
	Item	Condition Assessment Criteria	Pass/Fail
	А	The scrub is a good representation of the habitat type it has been identified as, based on its UKHab description (where in its natural range). The appearance and composition of the vegetation closely matches the characteristics of the specific scrub type. At least 80% of the scrub is native, and there are at least three native woody species, with no single species comprising more than 75% of the cover (except Hazel, Common Juniper, Sea Buckthorn or Box, which can be up to 100% cover).	Pass
	В	Seedlings, saplings, young shrubs and mature (or ancient or veteran) shrubs are all present.	Pass
	С	There is an absence of invasive non-native plant species (as listed on Schedule 9 of the WCA) and species indicative of sub-optimal condition make up less than 5% of ground cover.	Pass
	D	The scrub has a well-developed edge with scattered scrub and tall grassland and or forbs present between the scrub and adjacent habitat.	Fail - Scrub represents small area directly adjacent to managed modified grassland habitat
	E	There are clearings, glades or rides present within the scrub, providing sheltered edges.	Fail – Scrub represents a narrow margin along the modified grassland boundary

Good condition (3): Passes 5 criteria
Moderate condition (2): Passes 3 or 4 criteria
Poor condition (1): "Passes 2 or fewer criteria;

Table 4. Condition assessment of the mixed scrub habitat located along the proposed western access route from Chichele Road.

Ciricine reduction	inchele Road.				
Map location	Mixed scrub strip situated along the proposed western access route from Chichele Road				
Area	0.098ha				
Distinctiveness	Medium				
UK Hab Habitat	h3h – Mixed Scrub				
Туре					
UKHab Map Parcel ID	P2				
Condition	Poor condit	cion (score 1): Passes 2 or fewer criteria			
	Item	Condition Assessment Criteria	Pass/Fail		
	А	The scrub is a good representation of the habitat type it has been identified as, based on its UKHab description (where in its natural range). The appearance and composition of the vegetation closely matches the characteristics of the specific scrub type. At least 80% of the scrub is native, and there are at least three native woody species, with no single species comprising more than 75% of the cover (except Hazel, Common Juniper, Sea Buckthorn or Box, which can be up to 100% cover). Seedlings, saplings, young shrubs and mature (or ancient	Pass		
С		or veteran) shrubs are all present.	- "		
		There is an absence of invasive non-native plant species (as listed on Schedule 9 of the WCA) and species indicative of sub-optimal condition make up less than 5% of ground cover.	Fail — Buddleja spp represents more than 5% coverage of this habitat.		
	D	The scrub has a well-developed edge with scattered scrub and tall grassland and or forbs present between the scrub and adjacent habitat.	Fail - Scrub lacks a well-developed edge, with this habitat situated within a narrow strip between residential dwellings scattered trees within the grounds of a local school.		
	E	There are clearings, glades or rides present within the scrub, providing sheltered edges.	Fail – Scrub represents a narrow strip, with no clearings,		

	glades or rides present.
Good condition (3): Passes 5 criteria	
Moderate condition (2): Passes 3 or 4 criteria	
Poor condition (1): "Passes 2 or fewer criteria;	

Map location	Blackthorn scrub located along the sites north-western boundary			
Area	0.103ha			
Distinctiveness	Medium			
UK Hab Habitat	h3a – Blackthorn Scrub			
Туре				
UKHab Map	P8			
Parcel ID				
Condition	Poor condi	tion (score 1): Passes 2 or fewer criteria		
	Item	Condition Assessment Criteria	Pass/Fail	
	iteiii	The scrub is a good representation of the habitat type it	Fail – Blackthorn	
		has been identified as, based on its UKHab description	comprises of	
		(where in its natural range). The appearance and	more than 75% of	
		composition of the vegetation closely matches the	the total cover,	
		characteristics of the specific scrub type.	with two woody	
	Α	, "	species present.	
		At least 80% of the scrub is native, and there are at least		
		three native woody species, with no single species		
		comprising more than 75% of the cover (except Hazel,		
		Common Juniper, Sea Buckthorn or Box, which can be up		
		to 100% cover).		
			Fail – Blackthorn	
		Seedlings, saplings, young shrubs and mature (or ancient	plants are all of	
	В	or veteran) shrubs are all present.	similar age with	
		or veterally stitubs are all present.	little variation	
			noted.	
		There is an absence of invasive non-native plant species (as	Pass	
	С	listed on Schedule 9 of the WCA) and species indicative of		
		sub-optimal condition make up less than 5% of ground		
		cover.		
			Fail - Scrub lacks a	
		The scrub has a well-developed edge with scattered scrub	well-developed	
	D	and tall grassland and or forbs present between the scrub	edge situated	
		and adjacent habitat.	adjacent to well-	
			managed	
			Fail – Scrub	
		There are alcohologo alodo as side assessed with the	represents a	
	E	There are clearings, glades or rides present within the	narrow strip, with	
		scrub, providing sheltered edges.	no clearings,	
			glades or rides present.	

Moderate condition (2): Passes 3 or 4 criteria
Poor condition (1): "Passes 2 or fewer criteria;

3.2 Linear Habitats

The following tables (**Tables 6 – 9**) outline the condition assessments undertaken on the 18th January 2024 for the linear habitats on site. The habitat types which were not subject to a condition assessment included non-native & ornamental hedgerow as they have a predetermined condition of 'Low' under current guidance within The Statutory Metric.

Table 6. Condition assessment of the hedgerow located along the sites north-eastern boundary.

Map location	Hedgerow present along the site's north-eastern boundary		
Length	0.133km		
Distinctiveness	Low		
UK Hab Habitat	h2b – Hedgerow (nat	ive) &	
Туре			
UKHab Map	H1		
Parcel ID			
Condition	Good condition (scor	e 3): Passes all conditions bu	ut C1
	Hedgerow favoural	le condition attributes	
	Attributes and	Criteria (the minimum	Description
	functional	requirements for	
	groupings (A, B, C,	'favourable condition'	
	and D)		
	Core groups – appli	cable to all hedgerow types	
	A1. Height	>1.5m average along length	The average height of woody growth
			estimated from base of stem to the top
			of shoots, excluding any bank beneath
			the hedgerow, any gaps or isolated trees.
			trees.
			Newly laid or coppiced hedgerows are
			indicative of good management and
			pass this criterion for up to a maximum
			of four years (if undertaken according to
			good practice).
			A newly planted hedgerow does not
			pass this criterion (unless it is >1.5m
	A2. Width	>1.5m average along length	height). The average width of woody growth
	Az. Width	71.3111 average along length	estimated at the widest point of the
			canopy, excluding gaps and isolated
			trees.
			Outgrowths (e.g. blackthorn suckers) are
			only included in the width estimate
			when they are >0.5m in height.

	I	
B1. Gap – hedge base	Gap between ground and base of canopy <0.5m for 90% of length (unless 'line of trees')	Laid, coppiced, cut and newly planted hedgerows are indicative of good management and pass this criterion for up to a maximum of four years (if undertaken according to good practice). This is the vertical gappiness of the woody component of the hedgerow and its distance from the ground to the lowest leafy growth.
B2 - Gap - hedge canopy continuity	Gaps make up <10% of total length and	Certain exceptions to this criterion are acceptable. This is the horizontal gappiness of the woody component of the hedgerow.
canopy community	No canopy gaps >5m	Gaps are complete breaks in the woody canopy (no matter how small).
		Access points and gates contribute to the overall gappiness, but are not subject to the >5m criterion (as this is the typical size of a gate).
C1. Undisturbed ground and perennial vegetation	>1m width of undisturbed ground with perennial vegetation for >90% of length: • Measured from outer edge of hedgerow, and	This is the horizontal gappiness of the woody component of the hedgerow. Gaps are complete breaks in the woody canopy (no matter how small). Access points and gates contribute to the
	Is present on one side of the hedge (at least)	overall gappiness but are not subject to the >5m criterion (as this is the typical size of a gate).
C2. Undesirable perennial vegetation	Plant species indicative of nutrient enrichment of soils dominate <20% cover of the area of undisturbed ground	The indicator species used are nettles (<i>Urtica</i> spp.), cleavers (<i>Galium aparine</i>) and docks (<i>Rumex</i> spp.). Their presence, either singly or together, should not exceed the 20% cover threshold.
D1. Invasive neophyte species	>90% of the hedgerow is free of invasive non-native and neophyte species.	Neophytes are plants that have naturalised in the UK since AD 1500.
D2. Current damage	>90% of the hedgerow or undisturbed ground is free of damage caused by human activities	This criterion addresses damaging activities that may have led to or lead to deterioration in other attributes.
		This could include evidence of pollution, piles of manure or rubble, or inappropriate management practices (e.g. excessive hedge cutting).

Note: Passes are emboldened in Table above.

Condition categories for hedgerows with trees

 χ Good condition (3): No more than 2 failures in total;

AND
No more than 1 failure in any functional group
Moderate condition (2): No more than 5 failures in total; AND Does not fail both attributes in more than one functional group (e.g. fails attributes A1, A2, B1, C2 & E1 = Moderate condition)
Poor condition (1): Fails a total of more than 5 attributes; AND Fails both attributes in more than one functional group (e.g. fails attributes A1, A1, B1 & B2 = Poor condition)

Table 7. Condition assessment of the hedgerow located along the site's eastern boundary.

Map location	Hedgerow present al	ong the site's eastern bound	dary
Length	0.26km		
Distinctiveness	Medium		
UK Hab Habitat	h2b – Hedgerow (11	– Hedgerow with trees)	
Туре			
UKHab Map	H2		
Parcel ID			
Condition	Good condition (scor	e 3): Passes all conditions bu	ut C2
	Hedgerow favourab	le condition attributes	
	Attributes and	Criteria (the minimum	Description
	functional	requirements for	
	groupings (A, B, C,	'favourable condition'	
	and D)		
	Core groups – appli	cable to all hedgerow types	
	A1. Height	>1.5m average along length	The average height of woody growth
			estimated from base of stem to the top
			of shoots, excluding any bank beneath
			the hedgerow, any gaps or isolated trees.
			u ees.
			Newly laid or coppiced hedgerows are
			indicative of good management and
			pass this criterion for up to a maximum
			of four years (if undertaken according to
			good practice).
			A court atomical tradescent days and
			A newly planted hedgerow does not pass this criterion (unless it is >1.5m
			height).
	A2. Width	>1.5m average along length	The average width of woody growth
			estimated at the widest point of the
			canopy, excluding gaps and isolated
			trees.

		Outgrowths (e.g. blackthorn suckers) are
		only included in the width estimate
		when they are >0.5m in height.
		Laid, coppiced, cut and newly planted
		hedgerows are indicative of good
		management and pass this criterion for
		up to a maximum of four years (if
		undertaken according to good practice).
B1. Gap - hedge	Gap between ground and	This is the vertical gappiness of the
base	base of canopy <0.5m for	woody component of the hedgerow and
buse	90% of length (unless 'line	its distance from the ground to the
	of trees')	lowest leafy growth.
	or trees j	lowest leary growth.
		Certain exceptions to this criterion are
		acceptable.
B2 - Gap - hedge	a Cons make up 4100/ of	· ·
canopy continuity	Gaps make up <10% of total langth and	This is the horizontal gappiness of the woody component of the hedgerow.
canopy continuity	total length and	
	 No canopy gaps >5m 	Gaps are complete breaks in the woody
		canopy (no matter how small).
		A
		Access points and gates contribute to
		the overall gappiness, but are not
		subject to the >5m criterion (as this is
		the typical size of a gate).
C1. Undisturbed	>1m width of undisturbed	This is the horizontal gappiness of the
ground and	ground with perennial	woody component of the hedgerow.
perennial	vegetation for >90% of	Gaps are complete breaks in the woody
vegetation	length:	canopy (no matter how small).
	Measured from outer	
	edge of hedgerow, and	Access points and gates contribute to
	• Is present on one side of	the overall gappiness but are not subject
	the hedge (at least)	to the >5m criterion (as this is the typical
		size of a gate).
	Plant species indicative of	
perennial	nutrient enrichment of soils	(Urtica spp.), cleavers (Galium aparine)
vegetation	dominate <20% cover of the	and docks (Rumex spp.). Their presence,
	area of undisturbed ground	either singly or together, should not
		exceed the 20% cover threshold.
D1. Invasive	>90% of the hedgerow is	Neophytes are plants that have
neophyte species	free of invasive non-native	naturalised in the UK since AD 1500.
	and neophyte species.	
D2. Current damage	>90% of the hedgerow or	This criterion addresses damaging
	undisturbed ground is free	activities that may have led to or lead to
	of damage caused by	deterioration in other attributes.
	human activities	
		This could include evidence of pollution,
		piles of manure or rubble, or
		inappropriate management practices

Condition categories for hedgerows with trees:

Good condition (3): No more than 2 failures in total; AND No more than 1 failure in any functional group
Moderate condition (2): No more than 5 failures in total; AND Does not fail both attributes in more than one functional group (e.g. fails attributes A1, A2, B1, C2 & E1 = Moderate condition)
Poor condition (1): Fails a total of more than 5 attributes; AND Fails both attributes in more than one functional group (e.g. fails attributes A1, A1, B1 & B2 = Poor condition)

Table 8. Condition assessment of the hedgerow located along the southern access road

Tubic of containing	assessment or the new	gerow located along the sou	them decess read	
Map location	Hedgerow present along the southern access road			
Length	0.042km			
Distinctiveness	Medium	Medium		
UK Hab Habitat	h2b – Hedgerow (11	– Hedgerow with trees)		
Туре				
UKHab Map	H4			
Parcel ID				
Condition	Good condition (scor	e 3): Passes all conditions bu	ut B2 and D1	
	Hedgerow favourab	le condition attributes		
	Attributes and	Criteria (the minimum	Description	
	functional	requirements for		
	groupings (A, B, C,	'favourable condition'		
	and D)			
	Core groups – appli	cable to all hedgerow types		
	A1. Height	>1.5m average along length	The average height of woody growth	
			estimated from base of stem to the top	
			of shoots, excluding any bank beneath	
			the hedgerow, any gaps or isolated trees.	
			trees.	
			Newly laid or coppiced hedgerows are	
			indicative of good management and	
			pass this criterion for up to a maximum	
			of four years (if undertaken according to	
			good practice).	
			A newly planted hedgerow does not	
			pass this criterion (unless it is >1.5m	
			height).	
	A2. Width	>1.5m average along length	The average width of woody growth	
			estimated at the widest point of the	

1		
		canopy, excluding gaps and isolated trees.
		Outgrowths (e.g. blackthorn suckers) are
		only included in the width estimate
		when they are >0.5m in height.
		Laid, coppiced, cut and newly planted
		hedgerows are indicative of good
		management and pass this criterion for
		up to a maximum of four years (if
D1 Con hodge	Can between around and	undertaken according to good practice).
B1. Gap – hedge base	Gap between ground and base of canopy <0.5m for	This is the vertical gappiness of the
base	90% of length (unless 'line	woody component of the hedgerow and its distance from the ground to the
	of trees')	lowest leafy growth.
		Certain exceptions to this criterion are
		acceptable.
B2 – Gap – hedge	• Gaps make up <10% of	This is the horizontal gappiness of the
canopy continuity	total length and	woody component of the hedgerow.
	No canopy gaps >5m	Gaps are complete breaks in the woody
		canopy (no matter how small).
		Access points and gates contribute to the
		overall gappiness, but are not subject to
		the >5m criterion (as this is the typical
		size of a gate).
C1. Undisturbed	>1m width of undisturbed	This is the horizontal gappiness of the
ground and	ground with perennial	woody component of the hedgerow.
perennial	vegetation for >90% of	Gaps are complete breaks in the woody
vegetation	length:	canopy (no matter how small).
	Measured from outer	
	edge of hedgerow, and	Access points and gates contribute to
	Is present on one side of the hodge (at least)	the overall gappiness but are not subject to the >5m criterion (as this is the typical
	the hedge (at least)	size of a gate).
C2. Undesirable	Plant species indicative of	The indicator species used are nettles
perennial	nutrient enrichment of soils	(Urtica spp.), cleavers (Galium aparine)
vegetation	dominate <20% cover of	and docks (<i>Rumex</i> spp.). Their presence,
	the area of undisturbed	either singly or together, should not
	ground	exceed the 20% cover threshold.
D1. Invasive	>90% of the hedgerow is	Neophytes are plants that have
neophyte species	free of invasive non-native	naturalised in the UK since AD 1500.
	and neophyte species.	
D2. Current damage	>90% of the hedgerow or	This criterion addresses damaging
	undisturbed ground is free	activities that may have led to or lead to
	of damage caused by	deterioration in other attributes.
	human activities	
		This could include evidence of pollution,
		piles of manure or rubble, or
		inappropriate management practices (e.g. excessive hedge cutting).
		(C.B. CACESSIVE HEUSE CULLINS).

Note: Passes are emboldened in Table above.
Condition categories for hedgerows with trees:
Good condition (3): No more than 2 failures in total;
No more than 1 failure in any functional group
Moderate condition (2): No more than 5 failures in total;
Does not fail both attributes in more than one functional group (e.g. fails attributes A1, A2, B1, C2 & E1 = Moderate condition)
Poor condition (1): Fails a total of more than 5 attributes;
AND Fails both attributes in more than one functional group (e.g. fails attributes A1, A1, B1 & B2 = Poor condition)

Table 9. Condition assessment of the hedgerow located along the site's western boundary.

Table 9. Condition a		gerow located along the site	3 Western boundary.	
Map location	Hedgerow present al	ong the site's western boun	dary	
Length	0.096km			
Distinctiveness	Low			
UK Hab Habitat	h2b – Hedgerow (nat	tive)		
Туре				
UKHab Map	H5			
Parcel ID				
Condition	Moderate condition	(score 2): Fails conditions B1	., C2 and D2	
	Hedgerow favourab	le condition attributes		
	Attributes and	Criteria (the minimum	Description	
	functional	requirements for		
	groupings (A, B, C,	'favourable condition'		
	and D)			
	Core groups – appli	cable to all hedgerow types		
	A1. Height	>1.5m average along length	The average height of woody growth	
			estimated from base of stem to the top	
			of shoots, excluding any bank beneath	
			the hedgerow, any gaps or isolated trees.	
			tiees.	
			Newly laid or coppiced hedgerows are	
	indicative of good management and			
	pass this criterion for up to a maximum		pass this criterion for up to a maximum	
		of four years (if undertaken according t		
	good practice).			
			A newly planted hedgerow does not	
		pass this criterion (unless it is >1.5		
			height).	

Outgrowths (e.g. blackthorn sonly included in the widt when they are >0.5m in height	
1	th estimate
Laid, coppiced, cut and new hedgerows are indicative management and pass this cup to a maximum of fou undertaken according to goo	e of good criterion for ur years (if
B1. Gap – hedge base Gap between ground and base of canopy <0.5m for 90% of length (unless 'line of trees') B1. Gap – hedge base of canopy <0.5m for woody component of the hed its distance from the ground and base of canopy <0.5m for lowest leafy growth.	edgerow and
Certain exceptions to this c acceptable.	criterion are
B2 - Gap - hedge canopy continuity • Gaps make up <10% of total length and woody component of the Gaps are complete breaks in canopy (no matter how small)	hedgerow.
Access points and gates co the overall gappiness, bu subject to the >5m criterion	ut are not
the typical size of a gate). C1. Undisturbed >1m width of undisturbed This is the horizontal gapping	inoss of the
ground and ground with perennial woody component of the	
perennial vegetation for >90% of Gaps are complete breaks in	_
vegetation length: canopy (no matter how small	-
Measured from outer odge of hodgers ward. Assess points and gates so	antributa ta
edge of hedgerow, and Access points and gates co • Is present on one side of the overall gappiness but are	
the hedge (at least) to the >5m criterion (as this is	-
C2. Undesirable Plant species indicative of The indicator species used	are nettles
perennial nutrient enrichment of soils (<i>Urtica</i> spp.), cleavers (<i>Galiu</i>	
vegetation dominate <20% cover of the and docks (<i>Rumex</i> spp.). The	
area of undisturbed ground either singly or together,	-
exceed the 20% cover threshold	
	that have
neophyte species free of invasive non-native naturalised in the UK since A and neophyte species.	AD 1500.
D2. Current damage >90% of the hedgerow or undisturbed ground is free of damage caused by human activities human activities	to or lead to
This could include evidence of	of pollution, rubble, or

_				
		inappropriate	management	practices
		(e.g. excessive	hedge cutting).	
Note: Passes are emboldened in Table above.				
Condition categories	for hedgerows with trees:			
AND	(3): No more than 2 failures failure in any functional gro			
Moderate condition (2): No more than 5 failures in total;				
AND				
	th attributes in more than or & E1 = Moderate condition)	ne functional g	roup (e.g. fails	attributes
	(1): Fails a total of more than attributes in more than one foor condition)	•	p (e.g. fails attr	ributes A1,

4.0 PROPOSED CREATED HABITATS & NET GAIN ASSESSMENT

4.1 On-Site Proposals

Following consultation with Cala Homes Ltd, in order to minimise the loss of biodiversity on site, the following habitats are being retained, enhanced and created (please refer to the proposed Post-Development Layout appended for information on the locations of these habitats and **Section 5.0** below for details of habitat management). Condition assessment tables have also been provided as appropriate to indicate the targeted condition for each of the habitat types and which criteria will need to be met in order to achieve the desired condition.

4.1.1 Habitat Retention

The following habitats are due to be retained in their current condition:

- 0.03ha of mixed scrub habitat and 0.053ha of Blackthorn scrub habitat will be retained along the north-western boundary of the site.
- All hedgerows (H1, H2, H3, H4 and H6) bordering the site will be retained in their current condition.

4.1.2 Habitat Enhancement

The following habitats are due to be enhanced to a habitat of higher value or the same habitat of better condition:

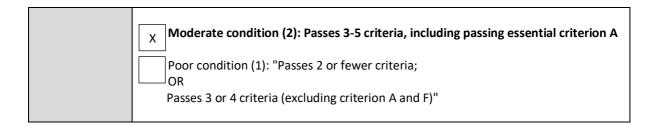
• 0.635ha of Modified Grassland (Low condition) will be enhanced to other neutral grassland of Moderate condition (**Table 10**)

•

Table 10. Condition criteria that need to be met in order to achieve the targeted 'Moderate' condition Other Neutral Grassland.

Map location	Modified Grassland will be enhanced to Other Neutral Grassland along the boundaries of					
	the site.					
Area	0.626ha					
Distinctiveness	Medium					
UK Hab Habitat Type	Other Neut	ral Grassland				
Habitat Parcel Reference	Pink areas (Post development Layout Map)				
Condition	Moderate condition (score 2): Fails criteria C, E and F					
	Item	m Condition Assessment Criteria Pass/Fail Justification				
	А	The parcel represents a good example of its habitat type, with a consistently high proportion of characteristic indicator species present relevant to the specific habitat type (and relative to Footnote 3 suboptimal species which may be listed in the UKHab description). ¹ Note - this criterion is essential for	Pass	An appropriate wildflower mix will be sown containing a dominance of other neutral grassland indicator species. Appropriate management will limit the density of sub-		

	achieving Moderate or Good condition for		optimal species as per
	non-acid grassland types only.		Section 5.0.
		Pass	The management
			regime detailed in
	Sward height is varied (at least 20% of the		Section 5.0 will
	sward is less than 7 cm and at least 20% is		encourage a healthy
В	more than 7 cm) creating microclimates		and dense sward that
	which provide opportunities for insects,		will be managed on a
	birds and small mammals to live and breed.		rotational basis across
			the site to provide the
			desired microclimatic
		Fail	variability.
		Full	Whilst management will encourage a
			will encourage a healthy and dense
			sward with little bare
	Cover of bare ground is between 1% and		ground, due to the
С	5%, including localised areas, for example,		potential for
	rabbit warrens ² .		recreational use/
			damage due to its
			proximity to residential
			dwellings.
		Pass	The management
	Cover of bracken <i>Pteridium aquilinum</i> is		regime detailed in
D	less than 20% and cover of scrub (including		Section 5.0 entails
	bramble <i>Rubus fruticosus</i> agg.) is less than		removal of encroaching
	5%.		Bracken and scrub.
	Combined cover of species indicative of	Fail	While management will
	suboptimal condition ³ and physical damage		discourage growth of
	(such as excessive poaching, damage from		sub-optimal species, it
	machinery use or storage, damaging levels		is expected that
	of access, or any other damaging		coverage may exceed
E	management activities) accounts for less		5% given its proximity
	than 5% of total area.		to residential units.
	If any invasive non-native plant species ⁴ (as		
	listed on Schedule 9 of WCA ⁵) are present,		
6 d d:	this criterion is automatically failed. itional Criterion – must be assessed for a	l non seid	
	sland types	ii iioii-acid	
grass	There are 10 or more vascular plant species	Fail	Given the relatively
	per m ² present, including forbs that are	T UII	small size of the
	characteristic of the habitat type (species		grassland areas, it is
	referenced in Footnote 3 and 5 cannot		considered that this
F	contribute towards this count).		criterion is unlikely to
	3 3 3 3 3 3 3 3 3 3 3 3 3 3 3 3 3 3 3 3		be feasible.
	Note - this criterion is essential for		
	achieving Good condition for non-acid		
	grassland types only.		
		•	
	Good condition (3): Passes 5 or 6 criteria includ	ing passing e	ssential
	criterion A and additional criterion F		



4.1.3 Habitat Creation

The following habitats are due to be created:

- Vegetated Garden will be created within the rear gardens of the residential dwellings. This habitat has a predetermined condition of 'Condition Assessment N/A' (1.051ha).
- 84No Individual Trees (Urban) of Moderate condition to be planted throughout public areas on site (0.342ha) (**Table 11**).
- Modified Grassland of moderate condition will be created in various patches across the site (0.082ha) (**Table 12**). The proposed creation of Modified grassland surrounding the play area has a targeted condition of poor due to the likelihood of recreational pressure in this area. As such this area has not been included in the assessment below (0.161ha)
- Two Sustainable Drainage System areas (SuDS) in Good condition will be created along the sites eastern and western boundaries (0.088ha) (**Table 13**).
- Other Neutral Grassland of moderate condition to be created along north-western edge of the proposed access road following the removal of sections of blackthorn and bramble scrub (Table 14) (0.027ha).
- A native hedgerow in good condition will be created along the sites eastern boundary to connect existing hedges 'H1' and 'H2' (0.093km) (**Table 15**). A further 12 non-native and ornamental hedgerows will also be created, however due to the pre-determined condition of this habitat type (poor), the outline of the condition assessment for hedgerows H7 H18 has not been included below.

Table 11. Condition criteria that need to be met in order to achieve the targeted 'Moderate' condition Individual Trees (Urban).

Map Location	84 No. Individual Trees to be planted both within green spaces and along road verges				
	(Orange	e dots)			
Area	0.342h	a (total using the tree helper)			
Distinctiveness	Mediur	n			
UK Hab Habitat	Individ	ual trees			
Туре					
Condition	Modera	Moderate condition (score 2):			
	Item Condition Assessment Criteria Pass/Fail Justification				
	А	The tree is a native species (or at least 70% within the block are native species).	Pass	Native tree species will be planted.	
	В	The tree canopy is predominantly continuous, with gaps in canopy cover making up <10% of total area	Pass	Individual trees automatically pass this criterion (with	

	and no individual gap being >5 m wide (individual		all trees due to be
	trees automatically pass this criterion).		spaced out sufficiently to allow
			full canopy growth).
С	The tree is mature (or more than 50% within the block are mature) ¹ .	Fail	Immature specimens will be planted.
D	There is little or no evidence of an adverse impact on tree health by human activities (such as vandalism, herbicide or detrimental agricultural activity). And there is no current regular pruning regime, so the trees retain >75% of expected canopy for their age range and height.	Pass	Only light pruning will be recommended to encourage healthy growth form such that expected canopy and height is still achieved. Trees will be inspected for adverse impacts from human activities and remedial action taken if anything is noted.
E	Natural ecological niches for vertebrates and invertebrates are present, such as presence of deadwood, cavities, ivy or loose bark.	Fail	Immature specimens will be planted which are anticipated to not yet have developed ecological niches.
F	More than 20% of the tree canopy area is oversailing vegetation beneath.	Pass/Fail	Trees will be planted along a mixture of road verges, SUDs and within areas of POS, with the latter passing this condition.
	ood condition (3): Passes 5 or 6 criteria Ioderate condition (2): Passes 3 or 4 criteria		
Poor condition (1): Passes 2 or fewer criteria			

Table 12. Condition criteria that need to be met in order to achieve the targeted 'Moderate' condition Modified grassland.

Map location	Modified grassland habitat will be created in patches throughout the site.					
Area	0.082ha					
Distinctiveness	Low					
UK Hab Habitat		ed Grassland				
	g4 – Moulin	eu di assidilu				
Type						
Condition	ivioderate d	Moderate condition (score 2): Fails essential criterion 2,4 and 5				
	Item	Condition Assessment Criteria	Pass/Fail	Justification		
	1	There must be 6-8 species per m ² . If a	Pass	An appropriate		
		grassland has 9 or more species per m² it		meadow grass mix		
		should be classified as a medium		will be sown		
		distinctiveness grassland habitat type. NB -		containing a dominance of		
		this criterion is essential for achieving moderate condition.		dominance of		
		moderate condition.		indicator species.		
				Appropriate		
				management will		
				limit the density of		
				sub-optimal species		
				as per Section 5.0.		
	2	Sward height is varied (at least 20% of the	Fail	Given the relatively		
		sward is less than 7 cm and at least 20% is more		limited size of the		
		than 7 cm) creating microclimates which		grassland areas, it is		
		provide opportunities for insects, birds and		not considered		
		small mammals to live and breed.		feasible to manage		
				sections on rotation		
				and it is therefore		
				expected that the		
				sward will be of a		
				uniform height.		
	3	Some scattered scrub (including bramble) may	Pass	The management		
		be present, but scrub accounts for less than		regime detailed in		
		20% of total grassland area. Note - patches of		Section 5.0 entails		
		shrubs with continuous (more than 90%) cover		removal of		
		should be classified as the relevant scrub		encroaching scrub.		
		habitat type.	F-:!!	NA/Initia managaran		
	4	Physical damage is evident in less than 5% of	Fail	While management		
		total grassland area. Examples of physical damage include excessive poaching, damage		activities will aim to		
		from machinery use or storage, erosion caused		avoid damage were possible, it is		
		by high levels of access, or any other damaging		expected that		
		management activities.		physical damage		
		management activities.		may exceed 5%		
				given its proximity		
				to residential units/		
				anticipated use by		
				residents.		
	5	Cover of bare ground is between 1% and 10%,	Fail	While management		
		including localised areas (for example, a		activities will aim to		
		concentration of rabbit warrens).		avoid damage were		
				possible, it is		
	LL	I.	J.			

			expected that physical damage may exceed 10% given its proximity to residential units/anticipated use by residents.
6	Cover of bracken less than 20%	Pass	The management regime detailed in Section 5.0 entails removal of encroaching Bracken.
7	There is an absence of invasive non-native species (as listed on Schedule 9 of WCA, 1981).	Pass	The management regime detailed in Section 5.0 will entail the removal/treatment of invasive non-native species.
criteri			
criteri	ondition (1): Passes 0, 1, 2 or 3 of 7 criteria; (

Table 13. Condition criteria that need to be met in order to achieve the targeted 'Good' condition for SUDs (Urban).

(Orban).					
Map location	Sustainable	Sustainable Drainage Features (Green shaded areas)			
Area	0.088ha				
Distinctiveness	Low				
UK Hab Habitat Type	u1 - Built-u	p areas and gardens (Sustainable drainage	e system – Si	uDS)	
Condition		Good condition (score 3): Passes all 3 core criteria and meet the requirement for good condition within criterion C			
	Item	Condition Assessment Criteria	Pass/Fail	Justification	
	Core Crite	eria – must be assessed for all urban habi	tat types		
			Pass	An appropriate	
				management regime to	
		Vegetation structure is varied, providing		create a mixture of	
		opportunities for vertebrates and		tussocky grassland/	
	l l A	invertebrates to live, eat and breed. A		wildflower areas will be	
		single structural habitat component or		cut in rotation, with the	
		vegetation type does not account for more		pond managed to	
		than 80% of the total habitat area.		provide a mixture of	
				vegetated and open	
				water areas within the	

			pond detailed in
			Section 5.0.
	The habitat parcel contains different plant	Pass	A variety of appropriate native species will be
	species that are beneficial for wildlife, for		planted around the
В	example flowering species providing		feature, with a suitable
	nectar sources for a range of invertebrates		wildflower mix sown
	at different times of year.		around the edges of the
	,		pond.
	Invasive non-native plant species (listed on	Pass	The management
	Schedule 9 of WCA) and others which are		regime detailed in
	to the detriment of native wildlife (using		Section 5.0 will include
	professional judgement) cover less than		the removal and
6	5% of the total vegetated area.		treatment of invasive
С			non-native species.
	Note – to achieve Good condition, this		
	criterion must be satisfied by a complete		
	absence of invasive non-native species		
	(rather than more than 5% cover)		
Additiona	Criteria – must be assessed for Bioswale		-
		Pass	A variety of appropriate
	Plant species are mostly native. If non-		native species will be
E1	native species are present, they should not		planted around the
E1	be detrimental to the habitat or native		feature, with a suitable wildflower mix sown
	wildlife.		around the edges of the
			pond.
		Pass	A variety of appropriate
			native species will be
			planted around the
52	The vegetation is comprised of plant		feature, with a suitable
E2	species suited to wetland or riparian		wildflower mix
	situations.		(Emorsgate EM8F)
			sown around the edges
			of the pond.
^	condition (3): Passes all 3 core criteria;		
└── AND	all and the second seco	taleter e to	6
Meets	the requirements for Good Condition w	itnin criterio	on C;
Mode	rate condition (2): Passes 3 or 4 of 5 criter	·ia;	
└─ OR			
Passes 5 of 5 of criteria but does not mee the requirements of for Good condition within criterion C.			
Poor c	ondition (1): Passes 2 or fewer of 5 criteri	a	

Table 14. Neutral grassland condition criteria that need to be met in order to achieve the targeted 'Moderate' condition.

Map location	Neutral Grassland created following removal of Blackthorn (P8) and Mixed scrub (P7)				
Area	0.027ha				
Distinctiveness	Medium	Medium			
UK Hab Habitat	g3c – Othe	g3c – Other Neutral Grassland			
Туре	0				
Condition	Moderate condition (score 2): Fails criteria C, E and F				
	Item	Condition Assessment Criteria	Pass/Fail	Justification	
		The parcel represents a good example of its	Pass	An appropriate	
		habitat type, with a consistently high		wildflower mix will be	
		proportion of characteristic indicator		sown containing a	
		species present relevant to the specific		dominance of other	
		habitat type (and relative to Footnote 3		neutral grassland	
	Α	suboptimal species which may be listed in		indicator species.	
		the UKHab description).1		Appropriate	
				management will limit	
		Note - this criterion is essential for		the density of sub-	
		achieving Moderate or Good condition for		optimal species as per	
		non-acid grassland types only.		Section 5.0.	
			Pass	The management	
				regime detailed in	
				Section 5.0 will	
				encourage a healthy	
				and dense sward that	
		Sward height is varied (at least 20% of the		will be managed on a	
		Sward height is varied (at least 20% of the sward is less than 7 cm and at least 20% is		rotational basis across	
	В	more than 7 cm) creating microclimates		the site to provide the	
	В	which provide opportunities for insects,		desired microclimatic	
		birds and small mammals to live and breed.		variability. This section	
		birds and smail mainings to live and breed.		will be managed	
				alongside the wider	
				area of enhanced	
				neutral grassland	
				habitat connected to	
				this newly created area.	
			Fail	Whilst management	
				will encourage a	
				healthy and dense	
		Cover of bare ground is between 1% and		sward with little bare	
	С	5%, including localised areas, for example,		ground, due to the	
		rabbit warrens ² .		potential for	
		Tabble Wallens .		recreational use/	
				damage due to its	
				proximity to residential	
				dwellings.	
		Cover of bracken <i>Pteridium aquilinum</i> is	Pass	The management	
		less than 20% and cover of scrub (including		regime detailed in	
	D	bramble <i>Rubus fruticosus</i> agg.) is less than		Section 5.0 entails	
		5%.		removal of encroaching	
				Bracken and scrub.	
	E	Combined cover of species indicative of	Fail	While management will	
		suboptimal condition ³ and physical damage		discourage growth of	

	(such as excessive poaching, damage from machinery use or storage, damaging levels of access, or any other damaging management activities) accounts for less than 5% of total area. If any invasive non-native plant species ⁴ (as listed on Schedule 9 of WCA ⁵) are present, this criterion is automatically failed.		sub-optimal species, it is expected that coverage may exceed 5% given its proximity to residential units.
Additiona grassland	Criterion – must be assessed for al types	l non-acid	
F	There are 10 or more vascular plant species per m² present, including forbs that are characteristic of the habitat type (species referenced in Footnote 3 and 5 cannot contribute towards this count). Note - this criterion is essential for achieving Good condition for non-acid grassland types only.	Fail	Given the relatively small size of the grassland areas, it is considered that this criterion is unlikely to be feasible.
Criterio X Model Poor c OR	condition (3): Passes 5 or 6 criteria includion A and additional criterion F rate condition (2): Passes 3-5 criteria, incondition (1): "Passes 2 or fewer criteria; 3 or 4 criteria (excluding criterion A and I	luding passi	

Table 15. Native hedgerow condition criteria that need to be met in order to achieve the targeted 'Good' condition.

condition.					
Map location	Hedgerow to be created along the sites eastern boundary to link hedgerows 'H1' and 'H2'				
Length	0.096km				
Distinctiveness	Low				
UK Hab Habitat	h2b – Hedgerow (native)				
Туре					
UKHab Map	H6				
Parcel ID					
Condition	Good condition (score 3): Fails conditions C1 (Due to location between residentia				
	development and adjacent amenity grassland)				
	Hedgerow favourable condition attributes				
	Attributes and Criteria (the minimum Description				
	functional requirements for				
	groupings (A, B, C, 'favourable condition'				
	and D)				
	Core groups – applicable to all hedgerow types				
	A1. Height >1.5m average along length The average height of woody growth				
	estimated from base of stem to the top				
	of shoots, excluding any bank beneath				

		the hedgerow, any gaps or isolated trees.
		Newly laid or coppiced hedgerows are indicative of good management and pass this criterion for up to a maximum of four years (if undertaken according to good practice).
		A newly planted hedgerow does not pass this criterion (unless it is >1.5m height).
A2. Width	>1.5m average along length	The average width of woody growth estimated at the widest point of the canopy, excluding gaps and isolated trees.
		Outgrowths (e.g. blackthorn suckers) are only included in the width estimate when they are >0.5m in height.
		Laid, coppiced, cut and newly planted hedgerows are indicative of good management and pass this criterion for up to a maximum of four years (if undertaken according to good practice).
B1. Gap – hedge base	Gap between ground and base of canopy <0.5m for 90% of length (unless 'line of trees')	This is the vertical gappiness of the woody component of the hedgerow and its distance from the ground to the lowest leafy growth.
		Certain exceptions to this criterion are acceptable.
B2 - Gap - hedge canopy continuity	Gaps make up <10% of total length and No canopy gaps >5m	This is the horizontal gappiness of the woody component of the hedgerow. Gaps are complete breaks in the woody canopy (no matter how small).
		Access points and gates contribute to the overall gappiness, but are not subject to the >5m criterion (as this is the typical size of a gate).
C1. Undisturbed ground and perennial vegetation	>1m width of undisturbed ground with perennial vegetation for >90% of length: • Measured from outer	This is the horizontal gappiness of the woody component of the hedgerow. Gaps are complete breaks in the woody canopy (no matter how small).
	edge of hedgerow, and Is present on one side of the hedge (at least)	Access points and gates contribute to the overall gappiness but are not subject to the >5m criterion (as this is the typical size of a gate).
C2. Undesirable perennial vegetation	Plant species indicative of nutrient enrichment of soils dominate <20% cover of	The indicator species used are nettles (<i>Urtica</i> spp.), cleavers (<i>Galium aparine</i>) and docks (<i>Rumex</i> spp.). Their presence,

_		T.,		
	the area of undisturbed	either singly or together, should not		
	ground	exceed the 20% cover threshold.		
D1. Invasive	>90% of the hedgerow is	Neophytes are plants that have		
neophyte species	free of invasive non-native	naturalised in the UK since AD 1500.		
	and neophyte species.			
D2. Current damage	>90% of the hedgerow or	This criterion addresses damaging		
	undisturbed ground is free	activities that may have led to or lead to		
	_			
	•			
		This could include evidence of pollution,		
		piles of manure or rubble, or		
		inappropriate management practices		
		(e.g. excessive hedge cutting).		
Note: Passes are emboldened in Table above. Condition categories for hedgerows with trees: x Good condition (3): No more than 2 failures in total; AND No more than 1 failure in any functional group Moderate condition (2): No more than 5 failures in total; AND Does not fail both attributes in more than one functional group (e.g. fails attribute A1, A2, B1, C2 & E1 = Moderate condition) Poor condition (1): Fails a total of more than 5 attributes; AND Fails both attributes in more than one functional group (e.g. fails attributes A2 A1, B1 & B2 = Poor condition)				
	Note: Passes are emicondition categories X Good condition AND No more than 1 Moderate cond AND Does not fail bo A1, A2, B1, C2 &	D1. Invasive neophyte species D2. Current damage >90% of the hedgerow or undisturbed ground is free of damage caused by human activities Note: Passes are emboldened in Table above. Condition categories for hedgerows with trees: X Good condition (3): No more than 2 failure AND No more than 1 failure in any functional ground is free of damage caused by human activities X Good condition (3): No more than 2 failure AND No more than 1 failure in any functional ground in the possible of the p		

4.2 Metric Calculation

Following the incorporation of the above measures into the DEFRA Statutory Biodiversity Metric, on site there is a net loss of – 15.43% in habitats (or -1.57 habitat units) and the trading rules are not satisfied (Fig 7). There is a net gain of 11.72% (or 0.57 hedgerow units) for linear habitats on site.

Figure 7. Screenshot of the 'headline results' output from the BNG assessment undertaken for the site using the DEFRA Statutory Biodiversity Metric.

FINAL RESULTS				
Total net unit change (Including all on-site & off-site habitat retention, creation & enhancement)	Habitat units Hedgerow units	-1.57 0.57		
(montaing an on-one of on-one montain retenues), erodulon a connactionally	Watercourse units Habitat units	-15.43%		
Total net % change (Including all on-site & off-site habitat retention, creation & enhancement)	Hedgerow units	11.72%		
(mondaing all off-one of out-one mondain retention, erodulon a childrenion)	Watercourse units	0.00%		
Trading rules satisfied?	No - Check Trading Summaries ▲			

4.3 Off-Setting

Despite steps being taken to deliver BNG units on site, it has not been possible to achieve the necessary 10% net gain or satisfy trading rules within the constraints of the site. Therefore, based on the 'Trading Summary Area Habitats' tab and 'Headline Results' tab, a total of 2.48 habitat units will be required to offset this development which must comprise of at least 1.04 units of broad 'heathland and shrub' habitat of medium distinctiveness.

At this stage, following consultation with Cala Homes Ltd, two viable solutions have been proposed to address the deficit in habitat units generated by the development footprint. An outline of these two options is provide below. It is anticipated that a detailed management strategy to deliver option 'B' will be providing following finalisation of the offsetting scheme.

4.3.1 Option 1 : Purchase of Biodiversity Units / Credits

Consultation with the Environment Bank have indicated that there is a suitable site located within the adjacent LPA of Tandridge District Council which can provide the required units/ credits which can be purchased to offset the footprint of this development.

4.3.2 Option 2: Bespoke Enhancement of Land to the east of Chalkpit Lane

Following discussions with a local landowner, a parcel of land located approximately 0.5km north of the site and situated directly adjacent to the M25, is available to provide opportunities for off-site biodiversity unit generation (subject to a conservation covenant or similar legally binding agreement). A map of the proposed scheme is included within the Appendix 'off site enhanced/ created habitats'. The assessed baseline of this site and an outline of the proposed habitat enhancements have been included below:

Figure 8. Map showing the location of the proposed off-site scheme (blue line) in relation to the site (red line). Note the full extent of the available offsetting area will not be required to offset this project (Google Earth, 2024)



4.3.2.1 Off-site Baseline

The site comprised of g4 modified grassland which has been maintained to a short sward height (Fig 9). Perennial Rye grass was the dominant species recorded within this habitat, with other species noted including Cock's Foot (Dactylis glomerata), Bristly Oxtongue (Helminthotheca echioides), Oxeye Daisy (Leucanthemum vulgare), Spear Thistle (Cirsium vulgare), Red Clover (Trifolium pratense), Ribwort Plantain (Plantago lanceolata), Ragwort (Jacobaea vulgaris), Dandelion (Taraxacum sp), Creeping Buttercup (Ranunculus repens), Hemp Agrimony (Eupatorium cannabinum), Pignut (Conopodium majus) and Teasel (Dipsacus fullonum). A strip comprising of a denser sward was noted running along the northern boundary of the site, with a higher species richness recorded within this area. Additional species recorded in this area included Common Vetch (Vicia sativa), Meadow Cranesbill (Geranium pratense), Clustered Dock (Rumex conglomeratus), and Common Fleabane (Pulicaria dysenterica).

The following tables (**Tables 16 & 17**) outline the condition assessments undertaken on the 5th December 2023 for the non-linear habitats on site. The assessed areas are based on the areas required to deliver habitat units necessary to offset the development.

Figure 9. Image showing modified grassland habitat within the proposed off-site scheme. Photo taken from the sites western boundary facing east (December, 2023)



Table 16. Baseline for modified grassland habitat within the off-site scheme (Poor condition)

Map location	Modified gr	Modified grassland comprising the central/ southern portion of the site			
Area	0.46ha	0.46ha			
Distinctiveness	Low				
UK Hab Habitat	g4 – Modifi	ed Grassland			
Туре					
Condition	Poor condit	ion (score 1): Fails essential criterion A.			
	Item	Condition Assessment Criteria	Pass/Fail		
		There are 6-8 vascular plant species per m ² present,	Fail – quadrats		
		including at least 2 forbs (these may include those listed in	were randomly		
		Footnote 1). Note - this criterion is essential for achieving	placed across the		
		Moderate or Good condition.	field on average		
			this field		
		Where the vascular plant species present are	supported less		
	A	characteristic of medium, high or very high distinctiveness			
		grassland, or there are 9 or more of these characteristic m².			
		species per m ² (excluding those listed in Footnote 1),			
		please review the full UKHab description to assess whether			
		the grassland should instead be classified as a higher			
		distinctiveness grassland. Where a grassland is classed as			
		medium, high, or very high distinctiveness, please use the			
		relevant condition sheet.			
		Sward height is varied (at least 20% of the sward is less	-		
	В	than 7 cm and at least 20% is more than 7 cm) creating			
		microclimates which provide opportunities for vertebrates			
		and invertebrates to live and breed.			

С	Any scrub present accounts for less than 20% of the total grassland area. (Some scattered scrub such as bramble Rubus fruticosus agg. may be present). Note - patches of scrub with continuous (more than 90%) cover should be classified as the relevant scrub habitat type.	-
D	Physical damage is evident in less than 5% of total grassland area. Examples of physical damage include excessive poaching, damage from machinery use or storage, erosion caused by high levels of access, or any other damaging management activities.	-
E	Cover of bare ground is between 1% and 10%, including localised areas (for example, a concentration of rabbit warrens).	-
F	Cover of bracken Pteridium aquilinum is less than 20%.	-
G	There is an absence of invasive non-native plant species ³ (as listed on Schedule 9 of WCA).	-
Criterio Moder X Poor co	condition (3): Passes 6 or 7 criteria including passing esson A rate condition (2): Passes 4 or 5 criteria including passing condition (1): "Passes 3 or fewer criteria; 4 - 6 criteria (excluding criterion A)"	

Table 17. Baseline for modified grassland habitat within the off-site scheme (Moderate condition)

Map location	Modified gr	Modified grassland comprising the strip situated along the northern boundary			
Area	0.1ha	0.1ha			
Distinctiveness	Low				
UK Hab Habitat	g4 – Modifi	ed Grassland			
Туре					
Condition	Good condi	tion (score 3): Fails essential criterion A.			
	Item	Condition Assessment Criteria	Pass/Fail		
	A	There are 6-8 vascular plant species per m² present, including at least 2 forbs (these may include those listed in Footnote 1). Note - this criterion is essential for achieving Moderate or Good condition. Where the vascular plant species present are characteristic of medium, high or very high distinctiveness grassland, or there are 9 or more of these characteristic species per m² (excluding those listed in Footnote 1), please review the full UKHab description to assess whether the grassland should instead be classified as a higher distinctiveness grassland. Where a grassland is classed as medium, high, or very high distinctiveness, please use the relevant condition sheet.	Pass		
	В	Sward height is varied (at least 20% of the sward is less than 7 cm and at least 20% is more than 7 cm) creating	Pass		

	microclimates which provide opportunities for vertebrates and invertebrates to live and breed.	
С	Any scrub present accounts for less than 20% of the total grassland area. (Some scattered scrub such as bramble <i>Rubus fruticosus</i> agg. may be present). Note - patches of scrub with continuous (more than 90%) cover should be classified as the relevant scrub habitat	Fail – Encroaching scrub along the northern boundary accounts for an area exceeding
D	Physical damage is evident in less than 5% of total grassland area. Examples of physical damage include excessive poaching, damage from machinery use or	Pass
E	storage, erosion caused by high levels of access, or any other damaging management activities. Cover of bare ground is between 1% and 10%, including localised areas (for example, a concentration of rabbit warrens).	Pass
F	Cover of bracken <i>Pteridium aquilinum</i> is less than 20%.	Pass
G	There is an absence of invasive non-native plant species ³ (as listed on Schedule 9 of WCA).	Pass
riterio x Moder A Poor co	ondition (3): Passes 6 or 7 criteria including passing ess	

4.3.2.2 Off-site Habitat Enhancement

The following habitats are due to be enhanced to a habitat of higher value or the same habitat of better condition:

• 0.33ha of Modified Grassland (Low condition) will be enhanced to Other Neutral Grassland of Moderate condition (**Table 18**) (**Fig 10**).

4.3.2.3 Off-site Habitat Creation

The following habitats are proposed for creation:

0.2ha of Mixed Scrub habitat will be created along the northern boundary of the site utilising
 0.1ha of Modified Grassland in poor condition and 0.1ha of Modified Grassland in good condition (Table 19) (Fig 10).

Table 18. Condition criteria that need to be met in order to achieve the targeted 'Good' condition Other Neutral Grassland.

Grassland.				
Map location	Modified G	Modified Grassland will be enhanced to Other Neutral Grassland within the offsetting		
	scheme			
Area	0.33ha			
Distinctiveness	Medium			
UK Hab Habitat	g3c - Other	Neutral Grassland		
Туре	0			
Condition	Good cond	ition (score 3): Passes all criteria		
	Item	Condition Assessment Criteria	Pass/Fail	Justification
		The parcel represents a good example of its	Pass	An appropriate
		habitat type, with a consistently high		wildflower mix will be
		proportion of characteristic indicator species present relevant to the specific		sown containing a dominance of other
		habitat type (and relative to Footnote 3		neutral grassland
	l l A	suboptimal species which may be listed in		indicator species.
		the UKHab description).1		Appropriate
		, ,		management will limit
		Note - this criterion is essential for		the density of sub-
		achieving Moderate or Good condition for		optimal species.
		non-acid grassland types only.		
			Pass	An appropriate
		Sward height is varied (at least 20% of the		management regime
		sward is less than 7 cm and at least 20% is		will be prescribed to
	B	more than 7 cm) creating microclimates which provide opportunities for insects,		encourage a healthy and dense sward that
		birds and small mammals to live and breed.		will be managed on a
		birds and small marrings to live and breed.		rotational basis.
			Pass	An appropriate
		Cover of bare ground is between 1% and		management regime
	l c	5%, including localised areas, for example,		will be prescribed to
		rabbit warrens.		avoid total bare ground
				cover from exceeding
			-	5%.
		Cover of bracken <i>Pteridium aquilinum</i> is	Pass	Management will include the removal of
		less than 20% and cover of scrub (including		encroaching bracken
	D	bramble <i>Rubus fruticosus</i> agg.) is less than		and scrub.
		5%.		
		Combined cover of species indicative of	Pass	Appropriate
		suboptimal condition ³ and physical damage		management will limit
		(such as excessive poaching, damage from		the density of sub-
		machinery use or storage, damaging levels		optimal species and the
		of access, or any other damaging		site will be protected
		management activities) accounts for less than 5% of total area.		from physical damage
		than 5% of total area.		through appropriate barriers/ measures.
		If any invasive non-native plant species (as		Sarriersy measures.
		listed on Schedule 9 of WCA) are present,		
		this criterion is automatically failed.		
	Additiona	I Criterion – must be assessed for a	l non-acid	
	grassland	types		

F	There are 10 or more vascular plant species per m² present, including forbs that are characteristic of the habitat type (species referenced in Footnote 3 and 5 cannot contribute towards this count). Note - this criterion is essential for achieving Good condition for non-acid grassland types only.	Pass	An appropriate wildflower mix will be sown containing a dominance of other neutral grassland indicator species. Appropriate management will limit the density of suboptimal species.
A criteri Mode Poor c	condition (3): Passes 5 or 6 criteria includon A and additional criterion F rate condition (2): Passes 3-5 criteria, inclondition (1): "Passes 2 or fewer criteria; 3 or 4 criteria (excluding criterion A and I	uding passin	

Table 19. Condition criteria that need to be met in order to achieve the targeted 'Moderate' condition Mixed Scrub

Map location	Mixed Scrub habitat will be created along the northern boundary of the site		
Area	0.2ha		
Distinctiveness	Medium		
UK Hab Habitat	h3h – Mixed	l Scrub	
Туре			
UKHab Map	P2		
Parcel ID		lii: / 2) 5 il ii i D 15	
Condition	Moderate c	ondition (score 2): Fails criteria B and E	
	Item	Condition Assessment Criteria	Pass/Fail
		The scrub is a good representation of the habitat type it	Pass – Planted
		has been identified as, based on its UKHab description	species will
		(where in its natural range). The appearance and	comprise of a
		composition of the vegetation closely matches the	mixture of native
		characteristics of the specific scrub type.	species.
	A		Management will
		At least 80% of the scrub is native, and there are at least	be undertaken to
		three native woody species, with no single species	ensure that one
		comprising more than 75% of the cover (except Hazel,	species does not
		Common Juniper, Sea Buckthorn or Box, which can be up	exceed 75% total
		to 100% cover).	cover.
			Fail - Immature
			shrubs will be
	В	Seedlings, saplings, young shrubs and mature (or ancient	planted which will
		or veteran) shrubs are all present.	limit the age variation in the
			scrub habitat.
		There is an absence of invasive non-native plant species (as	Pass –
		listed on Schedule 9 of the WCA) and species indicative of	Management will
	С	sub-optimal condition make up less than 5% of ground	include the
		cover.	removal of

			invasive non-	
			native species	
			Pass - Scrub lacks	
			a well-developed	
			edge, with this	
			habitat situated	
		The scrub has a well-developed edge with scattered scrub	within a narrow	
	D	and tall grassland and or forbs present between the scrub	strip between	
		and adjacent habitat.	residential	
		and adjacent nabitat.	dwellings	
			scattered trees	
			within the	
			grounds of a local	
			school.	
	E		Fail – Due to the	
		There are clearings, glades or rides present within the scrub, providing sheltered edges.	relatively small	
			size of the scrub	
			habitat, it is	
			unlikely that it will	
			provide the area	
			required to create	
			these features.	
	Good condition (3): Passes 5 criteria Moderate condition (2): Passes 3 or 4 criteria			
	Poor condition (1): "Passes 2 or fewer criteria;			
	Poor condition (1): Passes 2 or fewer criteria;			

4.3.2.4 Off-site Metric Calculation

Following the incorporation of the above measures into the DEFRA Statutory Biodiversity Metric, there is a *net gain of 169.37% (or 2.47 habitat units) within the off-site habitat*s (Fig 10)

Figure 10. Screenshot of the 'headline results' output from the off-site BNG assessment undertaken for the site using the DEFRA Statutory Biodiversity Metric.

	Habitat units	1.46	
Off-site baseline	Hedgerow units	0.00	
	Watercourse units	0.00	
0.000	Habitat units	3.93	
Off-site post-intervention	Hedgerow units	0.00	
(Including habitat retention, creation & enhancement)	Watercourse units	0.00	
Off -itt -l	Habitat units	2.47	169.37%
Off-site net change	Hedgerow units	0.00	0.00%
(units & percentage)	Watercourse units	0.00	0.00%

4.4 Overall Metric Calculation

Following the incorporation of the proposed offsite scheme with site baseline, *a net gain of 10.13%* (or 1.03 habitat units) is achievable through a combination of onsite and offsite offsetting measures (Fig 11).

Figure 11. Screenshot of the 'headline results' output from the overall BNG assessment undertaken for the site using the DEFRA Statutory Biodiversity Metric.

FINAL RESULTS		
Total net unit change (Including all on-site & off-site habitat retention, creation & enhancement)	Habitat units Hedgerow units Watercourse units	1.03 0.57 0.00
Total net % change (Including all on-site & off-site habitat retention, creation & enhancement)	Habitat units Hedgerow units Watercourse units	10.13% 11.72% 0.00%
Trading rules satisfied?	Yes√	

5.0 HABITAT MANAGEMENT

This section provides an outline of the habitat management prescriptions to create and enhance the proposed habitats within the site to meet the desired condition criteria for the purposes of delivering biodiversity net gain. It is anticipated that a comprehensive management plan for the delivery of off-site habitat units will be prepared following the finalisation of offsetting schemes. A comprehensive schedule of works detailing management and monitoring measures will also be prepared at this time (and this can be secured via an appropriately worded condition of planning).

5.1 Protection of Retained Habitats

All of the habitats to be retained or enhanced will be protected from damage during the works. The ecological buffer zone around the perimeter of the development area will be fenced using Heras fencing or similar to prevent access by machinery. Where large mature trees are present, they will be protected using standard arboricultural tree protection measures which include protection of the canopy and prevents root compaction.

No vehicles will enter the protective ring fencing and no materials will be stored within their circumference. All protective fencing must be in place prior to any construction machinery arriving on site, before any works on site get underway, and will remain in place until all work is completed. This will minimise the level of disturbance within the retained boundary habitat / buffer areas during the works and ensure the habitats and any wildlife species that may be using them are protected.

5.2 Other Neutral Grassland

5.2.1 Proposed Planting

Areas of modified grassland are proposed to be enhanced to other neutral grassland habitat along the boundaries of site, with sizable area along the site's western boundary. An area of neutral grassland will also be created along the north-western boundary following the removal of Blackthorn and Mixed Scrub habitat for the new access road. These grasslands will be established via sowing of a wildflower mix such as Emorsgate EM2 – Standard General Purpose Meadow Mixture which comprises of other neutral grassland indicator species such as Common Bent (*Agrostis capillaris*), Crested Dog's Tail (*Cynosurus cristatus*), Common Knapweed (*Centurea nigra*) and Agrimony (*Agrimonia eupatoria*). The sowing of these seeds will be completed either during the Spring (March-May) or the late Summer (August-October) when the temperatures are warm, and the ground is dry. The seed must be surface sown at an even distribution throughout the entire landscaped area.

5.2.2 Management

Wildflower areas do not require any additional watering or fertilizer. Cutting a meadow and removing the clippings retains low nutrient levels in the soil and suppresses coarse grasses which would otherwise out-compete the wildflowers. It is recommended the wildflower grassland undergoes two annual cuts. The growth should be cut back to a height of 50-75mm. The cut grass should be dried on site. Cuttings should be left in situ for approximately one week, after this the arisings are to be removed from site.

First year management: Perennial species take at least a full year to establish. For newly sown areas the first summer will be dominated by annual weeds (species indicative of sub-optimal condition) arising from the soil seed bank and by grass growth. This should be controlled by mowing throughout the first year to minimise competition and weed seed production.

Management Once Established: During the second year it is recommended that the wildflower areas are left to flower and will be cut in mid-summer. However, this should not be cut in May or early June due to nesting birds. Mowing in mid-June brings a premature end to the flowers and can compromise nesting birds, which do not fledge until late July, insects and other wildlife. If some mowing has to take place at this time, sections should be cut at different dates to prolong the overall flowering season and give wildlife a chance to move. The second annual cut should be undertaken during late Autumn. Grassland which is consistently cut late in the season, in August and September, year on year reduces species diversity as late cutting gives more time for coarse grasses and other dominant plants to grow unchecked. To maintain maximum diversity and flowering interest the development buffers should be managed at different times from late June to the end of August. Varying the mowing times from year to year is the best way to maintain a diverse balanced sward and minimise cover of sub-optimal species.

Targeted scrub, bracken and invasive plant removal should also be carried out as needed to prevent encroachment into the grassland.

5.3 Modified Grassland

5.3.1 Proposed Planting

Areas of modified grassland located around the proposed recreational areas and flats will be created through the sowing of Emorsgate EL1 - Flowering Lawn Mixture, with these areas maintained as mown flowering lawns.

5.3.2 Management

First year management: During the first year the grassland areas must be regularly maintained to a height of 40-60mm every 3-4 weeks (or more frequently as needed) during the growing season to prevent the establishment of weeds. All arisings must be taken from site to prevent the addition of too many nutrients into the soil. If necessary, glyphosate-based weed killer can be used to spot treat any areas with dense patches of Nettles or Bramble.

Management Once Established: Once the seed is established after the first year, regular mowing is still expected within these areas which will result in a shorter sward height however grass should not be cut lower than 25-40mm. Wherever possible, mowing will be relaxed from late June for 4-8 weeks to allow flowering of herbaceous species and enhance the benefit of this habitat for local wildlife.

Targeted scrub, bracken and invasive plant removal should also be carried out as needed to prevent encroachment into the grassland.

5.4 Individual (Urban) Trees

5.4.1 Proposed Planting

Native trees will be planted throughout the site with recommended species including Field Maple (*Acer campestre*), European Hornbeam (*Carpinus betulus*), Hawthorn (*Crataegus monogyna*), Small-Leaved Lime (*Tilia cordata*) and Rowan (*Sorbus aucuparia*).

Planting will be carried out in the first year. The best time to plant is late autumn and it is recommended to avoid freezing temperatures or heat. Rootgrow or Bonemeal will be applied to the new plants to encourage healthy root growth.

5.4.2 Management

These trees will require additional management to ensure that they remain in the desired moderate condition and develop correctly. Weeding will be undertaken around the base of the trees in all years. Wood chips or raked hay can be used to suppress weed growth, if desired, if deposited around the base of the scattered trees as mulch. Trees that are fruiting will not be cut to ensure the formation of fruiting bodies.

Years 1-2: The newly planted trees will be inspected annually to assess their condition. These monitoring visits will assess the general health of the trees and determine if any remedial action is required. Any plants that are removed, die or become seriously damaged or defective shall be replaced like for like in the next planting season.

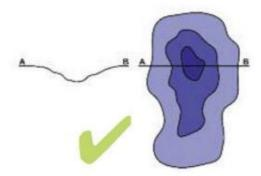
Years 3-5: The trees will be subject to light pruning as required in October to ensure that they are developing healthy growth forms (but pruning will not be extensive enough to restrict expected canopy or height for their species). Dead or diseased trees will be replaced as outlined in Years 1 and 2.

5.5 SUDs

5.5.1 Considerations for Construction

Ideally the margins of the SUDs should be shallow. The best ecologically valuable ponds have 'gentle shelving edges. Therefore, whilst excavating the SUDs it will be ensured that the SUDs have sloping edges to ensure there is a shallow water environment at less than 1:5 (12°) and preferably less than 1:20 (3°) (Freshwater Habitats 2013) (Fig 12). The SUDs depth will vary across the SUDs. Creating shelves is one option for obtaining different depths. It is anticipated that a hydraulic assessment undertaken by an appointed contractor will conducted prior to the works which will determine the size and depth of the SUDs dependent on factors such as the catchment areas and rainfall events.

Figure 12. Design of SUDs showing varying depths at a gently sloping level (Freshwater Habitats 2013)



5.5.2 Proposed Planting

The SUDS will be designed to hold some water all year round and planted with a variety of native species surrounding the pond through the sowing of a wildflower mixture such as Emorsgate EM8F – Wild Flowers for Wetlands (*or similar as approved by an ecologist*). Additionally, the edges of the pond are recommended to be sown with Emorsgate EP1 - Pond Edge Mixture (*or similar as approved by an ecologist*) on particular boundaries of the pond.

5.5.3 Management

In the early years, blanket weed could cover ponds. This should be pulled out carefully. Once the pond has settled blanket weed will usually be kept in check by pond animals. Any plant that starts to dominate should be thinned out. Only one third of a pond should be cleared per year.

Once cleared, plants or debris should be left along the edge for a few days to allow any trapped wildlife to return to the water.

Frog (*Rana temporaria*) spawning is usually the first to take place within freshwater habitats, starting as early as January. From February adult Newts emerge from hibernation and make their way to aquatic habitat where they then breed. Common Toads (*Bufo bufo*) also congregate in ponds in early spring, often shortly after Frogs. All three amphibians then lay eggs in early Spring. Common Toads then move away from ponds into terrestrial habitat. In summer metamorphosis takes place.

As a result, the best time for pond management is late October. Tadpoles would have left the pond and adult amphibians have not yet gone into hibernation at this time. Ponds should not be disturbed in mid-winter as this might expose hibernating amphibians to severe cold, for example Newts will be hibernating in damp areas nearby to the pond and Frogs are known to hibernate at the bottom of ponds (Freshwater Habitats Trust, 2015b).

Aquatic vegetation within the ponds will be managed every five years to maintain a ratio of approximately 50:50 plants to open water to provide opportunities for breeding amphibians. In addition, the ponds will be dredged every five years to remove decomposing organic matter and silt, which will help to maintain depth and water quality.

The tussocky grassland and wildflower areas surrounding the ponds will be cut once annually in September, once the wildflower species have set seed, and to a minimum sward height of 15cm (with

arisings removed). Cutting within these habitats will be undertaken by hand-held strimmer to prevent unnecessary disturbance and harm to reptiles and amphibians. These areas will be cut in rotation to leave areas of longer grass. The best time of year to carry out management to minimise the impact on reptiles is from October – late February. This will involve reducing the grass level to no shorter than 15cm.

5.6 Hedgerows

5.6.1 Proposed Planting

In order to create a hedgerow to bridge the connectivity between 'H1' and 'H2', planting using native species of shrubs along the boundary to gap up the existing area will be undertaken. It is recommended that the ground is prepared by digging a strip approximately 60-90 cm in width in the gaps present within the current hedgerow structure. All weeds present in the soil are to be removed during soil preparation and woodchip removed from this area. Plants will comprise of 40-60cm bare roots planted at a density of 4-6 plants per metre, with plants supported by appropriate shrub guards and stakes (to be removed following establishment). Gap planting will be undertaken in two staggered rows with a 50cm gap left between the rows.

Species will include a mixture of; Blackthorn (*Prunus spinosa*), Dog Rose (*Rosa canina*), Guelder Rose (*Viburnum opulus*), Hazel (*Corylus avellana*), Holly (*Ilex aquifolium*), Hawthorn (*Crataegus monogyna*), Pedunculate Oak (*Quercus robur*) and Honeysuckle.

5.6.2 Hedgerow Management

To enable a successful outcome, future management of the hedgerow will require ongoing management works. This will include monitoring, prescriptive tasks and implementation of necessary works. The Hedgerow Management and Wildlife (Barr et al, 2011) document outlines three important factors in how hedgerows are managed that affect resident mammal populations (and have therefore formed the basis of the recommendations in this section):

- 1. The type and amount of food available within the hedgerow. Favourable conditions being a large invertebrate population or prolific annual seed and berry crop.
- 2. The vegetation structure and composition of the hedgerow. For instance, a dense, herb-rich basal layer or a continuous line of hedgerow trees is preferred by several species.
- 3. The continuity and connectivity of the hedge within the landscape. For instance, a hedgerow that connects patches of small farm woodlands will have greater value as a corridor for the dispersal of mammals.

Favourable management will be implemented to benefit bird nesting/ foraging resources and other small mammals that may utilise this feature. As established earlier in this document, all management works must be timed to take place between November – March, to minimise disturbance to wildlife (and nesting birds) and allow wildlife to take advantage of foraging resources produced in the autumn. The key points of the management prescriptions will therefore be as follows (adopting recommendations as outlined within Bright and MacPherson 2002):

- Cutting will be done on a 3-year cycle (part of the hedge on site cut during the first year, another part of the hedges cut during second year and no cutting during the third year), to provide sustained foraging opportunities across the site every active season. Hedgerows will be allowed to develop into a tall, dense, bushy structures and maintained at a height of 3 (preferably 4) meters.
- A proportion of hedge (at least 30%) should be left to grow for at least 7 10 years.
- If the size of the hedgerow needs to be reduced, avoid cutting the top and cut one side.
- The entire extent of the hedgerow should not be cut in any one year, so that some heavy fruiting hedges are always present. As recommended within the 'Ecological Management Plan' (ACD Environmental, 2022), the hedgerow will be subject to a 10 year management programme, with block approximately 30m in length managed in one year. Neighbouring blocks will not be cut in subsequent years, therefore allowing dormice 'to move freely between freshly cut blocks and neighboring uncut blocks'.
- Flails should not be used if possible meaning management works will likely involve cutting using hand tools

5.7 Compliance Check

A compliance visit will be completed by a suitably qualified ecologist once the construction phase of the development has been completed. The check will be conducted annually for the first 5 years post-completion, and every 5-years thereafter until year 30. The compliance check will be carried out during a suitable time of year and in suitable weather conditions. The ecologist will check the condition of all of the habitats on site to assess if they have been achieved and make an assessment if any recommended changes are required to management.

On completion of the visit, a Biodiversity Net Gain (BNG) monitoring report will be compiled, including the following:

- Assessment of habitats against the objectives defined in this management plan,
- Any presence of target species noted during the compliance check,
- Date stamped photographic evidence taken from fixed monitoring points, of which will be the
 central point of each land parcel per habitat type as listed in Section 4.0, during the first
 compliance check after the construction phase,
- Detailed site notes including a condition assessment for each habitat type listed in Section 4.0
 using the condition criteria within the Technical Annex 1 (DEFRA, 2023b),
- Detailed specific recommendations on management actions to promote growth and establishment of target species / habitats including timescales for undertaking actions (if required) and marked site plans to show the actions,
- Management of the above recommended actions must be carried out in the next phase and report of any details,
- Each BNG monitoring report will be written up in accordance with the BNG Habitat Monitoring Report template provided by Natural England (2023) and will be sent to the LPA.

5.8 Safeguarding

The developer and project manager will be responsible for briefing all site personnel of the ecological sensitivities of the site and implementing the habitat enhancement, creation and management

measures outlined within **Sections 4.0 & 5.0**. If any protected species are encountered during the construction works, it will be the responsibility of the project manager to cease works and immediately contact an ecologist for advice.

5.9 Post-Construction Habitat Creation

It is anticipated that a comprehensive management plan for the delivery of off-site habitat units will be prepared following the finalisation of offsetting schemes. A comprehensive schedule of works detailing the indicative timings associated with the habitat creation and enhancements to be undertaken after all construction works on site have been completed will also be prepared at this time.

5.10 Management Responsibilities

A management contractor that will assume responsibility for the management and maintenance of the newly created and enhanced habitats has not been appointed at this stage (to be updated upon appointment). When required, responsibility will include ensuring all management works are completed and qualified ecologists, arborists or landscape managers are contracted, etc. Upon the transfer of land, the new landlords shall bear responsibility for the management and maintenance of habitats within their curtilage. All management works as described above will need to be secured by a Section 106 agreement for the site that will legally oblige the appointed contractor or other agreed party to carry out the works.

A formal review process will be implemented when objectives and management recommendations are not reached / roles and responsibilities are not fulfilled as agreed. The details of this formal review process are as below:

- A suitably qualified ecologist will visit the site to conduct the compliance check
- The compliance check will include the write up and submission of a BNG Habitat Monitoring report
- The ecologist will review the success for BNG that the previous recommendations or management actions have for the target species / habitats
- The project manager is contacted by the ecologist and is informed of the recommendations or management actions which have not been fulfilled to identify what or who is responsible
- The BNG Habitat Monitoring report will include a section addressing any raised issues identified during the compliance check
- The BNG Habitat Monitoring report is submitted to the LPA for review and comment

6.0 REFERENCES

DEFRA (2023a) *Creating a habitat management and monitoring plan for biodiversity net gain.* Available at: https://www.gov.uk/guidance/creating-a-habitat-management-and-monitoring-plan-for-biodiversity-net-gain

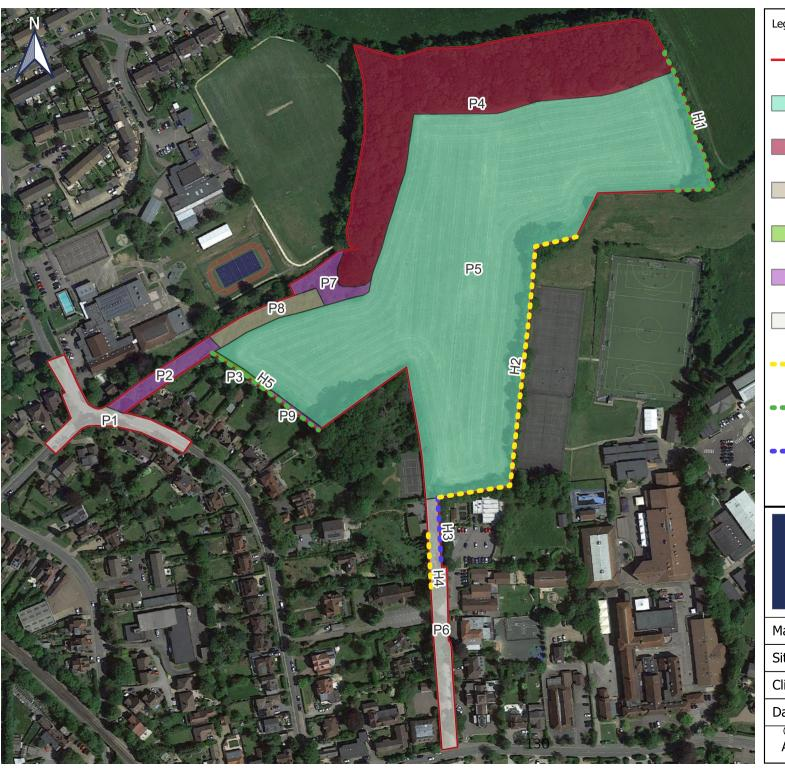
DEFRA (2023b) *Statutory Biodiversity Metric Tools and Guides.* Available at: https://www.gov.uk/government/publications/statutory-biodiversity-metric-tools-and-guides


Emorsgate Seeds (2024). *EL1 – Flowering Lawn Mixture*. Available at: https://wildseed.co.uk/product/mixtures/complete-mixtures/special-habitat-mixtures/flowering-lawn-mixture/

Emorsgate Seeds (2024). *EM2 – Standard General Purpose Meadow Mixture*. Available at: https://wildseed.co.uk/product/mixtures/complete-mixtures/general-purpose-meadow-mixture/

Natural England (2023) *BNG Habitat Monitoring Report Template*. Available at: https://publications.naturalengland.org.uk/publication/5813530037846016

UKHab Ltd. (2023). The UK Habitat Classification – Version 2.0.







K4 Keppel, Daedalus Park Daedalus Drive Lee on the Solent, PO13 9FX E: info@ecosupport.co.uk

T: 01329 832 841

Мар	Baseline Habitats	
Site	Chichele Road, Oxted	
Client	Cala Homes	
Date	30/01/2024	
© This map is the copyright of Ecosupport Ltd. Any unauthorised reproduction or usage by any		

person is prohibited.



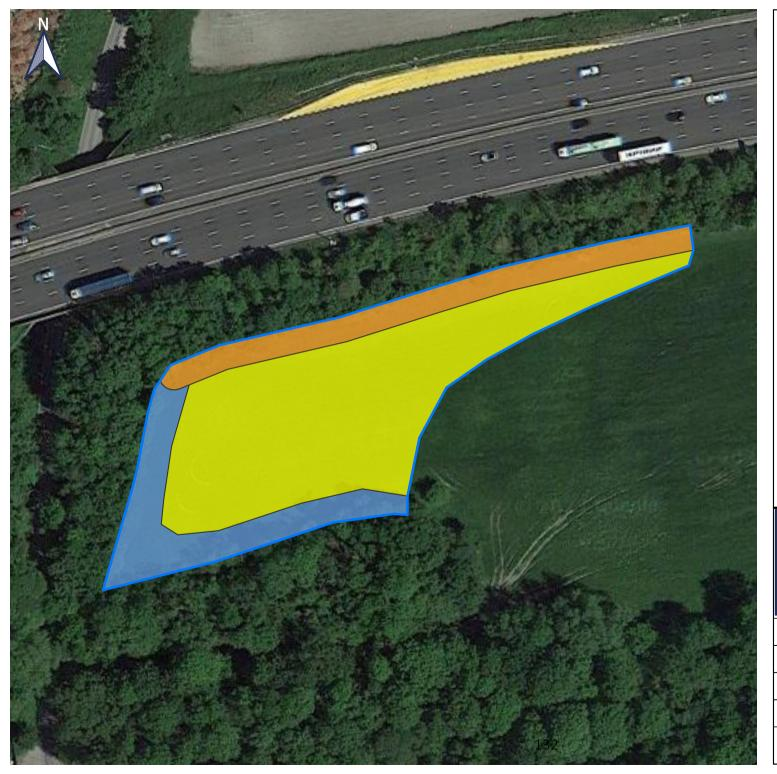




K4 Keppel, Daedalus Park Daedalus Drive Lee on the Solent, PO13 9FX E: info@ecosupport.co.uk T: 01329 832 841

Мар	Post-Development Layout	
Site	Chichele Road, Oxted	
Client	Cala Homes	
Date	31/01/2024	
© This map is the copyright of Ecosupport Ltd.		

Any unauthorised reproduction or usage by any person is prohibited.



Legend

Off Site Area Boundary (0.56 ha)

0.1 ha Mixed Scrub (to be created on existing poor condition Modified Grassland)

0.1 ha Mixed Scrub (to be created on existing good condition Modified Grassland)

0.36 ha Other Neutral Grassland (enhanced from poor condition Modified Grassland)



K4 Keppel, Daedalus Park
Daedalus Drive
Lee on the Solent, PO13 9FX
E: info@ecosupport.co.uk
T: 01329 832 841

Мар	Off Site Enhanced / Created Habitats
Site	Chichele Road, Oxted
Client	Cala Homes
Date	31/01/2024

© This map is the copyright of Ecosupport Ltd. Any unauthorised reproduction or usage by any person is prohibited.